

# Memo

Date:	Monday, November 18, 2019
Project:	US16 Corridor Study
To:	Study Advisory Team
From:	HDR

Subject: Tourist and Commuter Surveys

# **Executive Summary**

As part of the public involvement process for the US16 Corridor Study from Cathedral Drive/Fairmont Boulevard in Rapid City, south to the Keystone Wye, tourist and commuter surveys were collected to gain traveler information from those who use the highway facility in a varying manner. US16 is the gateway to Mount Rushmore and the Black Hills from Rapid City and experiences a high volume of tourist traffic during the summer months. Additionally, the corridor also serves as a commuter route into Rapid City for several communities in the central black hills region.

The eight question tourist surveys were conducted during the month of August at three locations along the corridor during the Sturgis Motorcycle Rally and also the week following the conclusion of the Sturgis event. Tourist survey locations included: Reptile Gardens near the US16/Neck Yoke Road intersection, the Rushmore Shadows Campground/Resort located near Busted Five Lane, and at the Keystone Visitors Center in Keystone, SD. The tourist survey was also available in an on-line format via a link from the study website at <u>www.US16corridor.com</u>.

A total of 112 hardcopy tourist surveys were completed during the pop-up events and 8 on-line surveys were completed via the study website. In summary, approximately 52% of the tourist respondents researched their route prior to traveling, and over three-fourths of the tourists have travelled on the US16 Corridor before. Nearly all of the tourists surveyed felt safe traveling within the study area and believed travel through the corridor was easy, i.e. good signage, access, and no congestion (95% and 92% respectively). Approximately 87% of the respondents felt the speed limits along the corridor were "just right". The top noted improvements identified by tourists included:

- Better signage (7)
- Additional turn lanes (7)
- Improved access at Neck Yoke Road (2)
- More speed limit signs (2)
- Additional traffic signals (2)
- Lower speed limits (2)
- Slow vehicle climbing/acceleration lane (2)



- Roadway lighting (2)
- Improved corridor access (2)
- There were multiple improvements identified which did not receive more than one vote

The top two methods identified by the tourists surveyed to receive travel updates included the internet/web and email. Other suggested methods of communication included text messages, digital message boards, social media, and "other". A listing of the tourist survey questions and specific results are included in the tourist survey section of this memorandum.

An eight question commuter survey was also developed and made available at the first Study Public Meeting/Open House, the Mount Rushmore Road Group meeting/presentation, the Zion Church meeting/presentation, the Hill City Chamber of Commerce/Visitor Center, Hill City – City Hall, and at the Hill City Senior Center. The commuter survey was also available in an on-line format via a link from the study website at <u>www.US16corridor.com</u>.

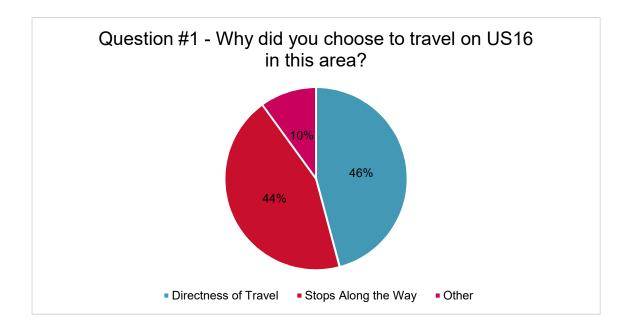
A total of 68 hardcopy commuter surveys and 132 on-line surveys were completed during/after meetings/presentations, pop-up events, and the on-line survey period. In summary, approximately 59% of the commuter respondents feel safe driving on US16 within the study area. The top areas which commuters who were surveyed do not feel safe include: the segment of US16 from Catron Boulevard to Fairmont/Cathedral (61), Neck Yoke Road intersection (53), the Moon Meadows Drive intersection (19), and the US16/16B/Catron intersection (18). Of the respondents, 58% felt the posted speed limits along the corridor are "just right" and 57% believed that the facility provides an "easy" commute. The following items were noted which would improve the commute for the hardcopy survey respondents:

- Lower speeds (9)
- Additional turn lanes (8)
- Better signage (6)
- New traffic signals (5)
- Catron intersection improvements (3)
- Additional lighting (2)
- Several items received one vote

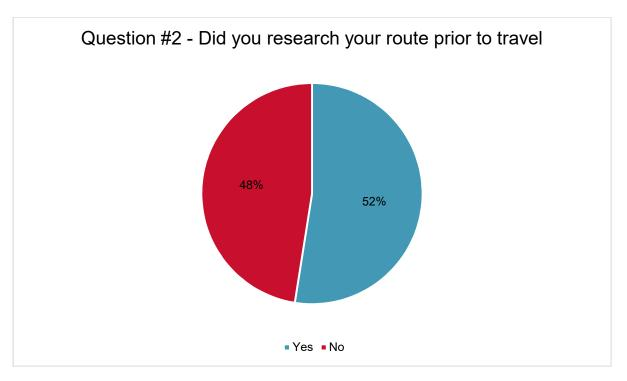
The top 3 improvements which would enhance the corridor user experience were: intersection improvements (at Catron/16B and Neck Yoke Road), additional turn lanes, and improved access. The top method identified for commuter travel notification was by text message. Other popular methods included email, message boards, social media, and the web. A listing of commuter survey questions and specific results are included in the commuter survey section of this memorandum.

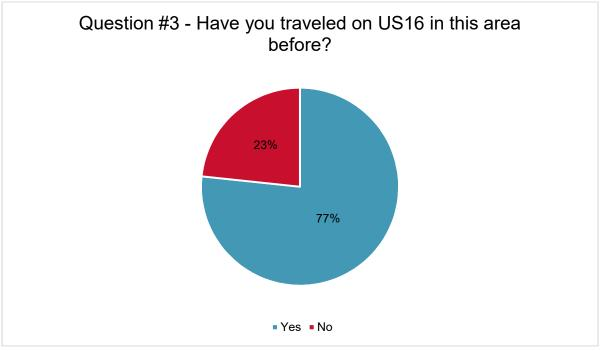
# **Tourist Surveys**

The US16 corridor within the study area is the gateway to the Black Hills and many tourist destinations including the Mount Rushmore National Memorial, Custer State Park, and recreation areas within the Black Hills National Forest. Tourist traffic is heaviest from Memorial Day through the Labor Day weekend, which also includes a notable increase in traffic volumes during the annual Sturgis Motorcycle Rally held in early August. A tourist survey was developed to gauge how infrequent users of the study corridor facilities view the corridor from a safety and overall transportation experience. A hardcopy survey was available during two hour pop-up survey events and an on-line version was available on the study website. Tourist pop-up surveys were conducted at Reptile Gardens near the US16/Neck Yoke Road intersection, at the Rushmore Shadows Resort/Campground near Busted Five Lane, and at the Keystone Visitors Center in Keystone, SD during the Sturgis Motorcycle Rally and the week following. A total of 112 hardcopy surveys were completed and eight on-line surveys were completed. The tourist survey questions and a graphical summary of results are as follows:

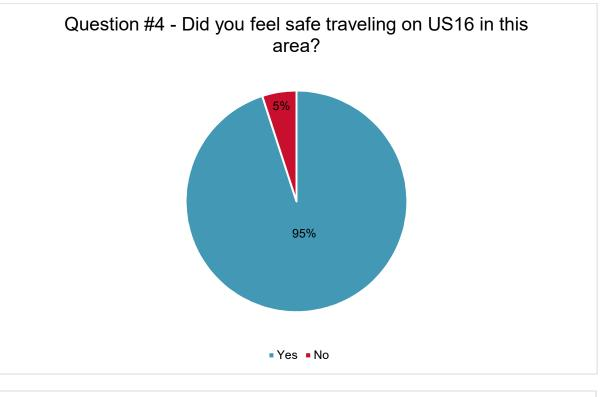


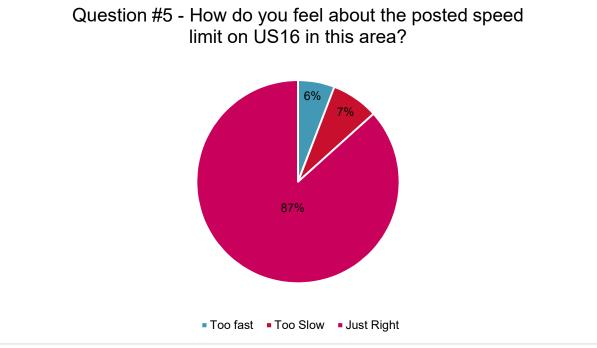




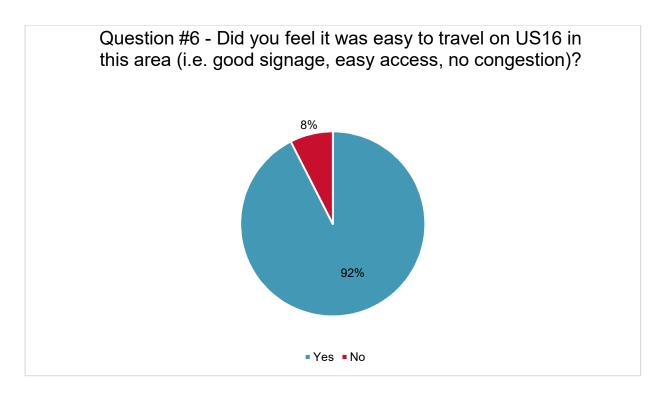








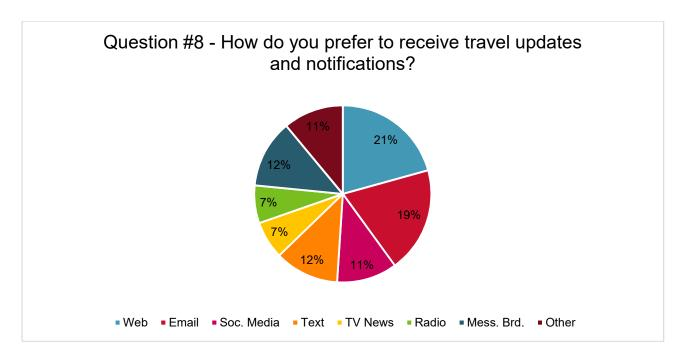




Question #7 – How could your experience travelling US16 be improved?

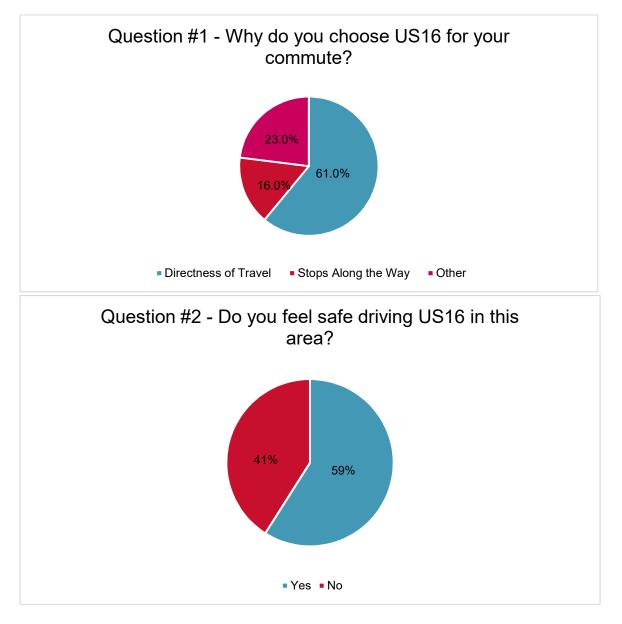
Additional Turn Lanes (7)	Neck Yoke Better Access (2)	More Speed Enforcement
Better Signage (7)	Turn Around Spots	Better access in/out (2)
Exit Ramps	Better Signal Timing	Lighting
Additional Signals (2)	Lower Speed Limit (2)	Improved access
Frontage Roads	More Speed Limit Signs (2)	Reflected Pavement Markings
Re-surface	Higher Speed Limit	Rockerville Exits Improved
Electric Vehicle Charging	Too Many Signals by Rapid City	Slow Vehicle Climbing Lane (2)



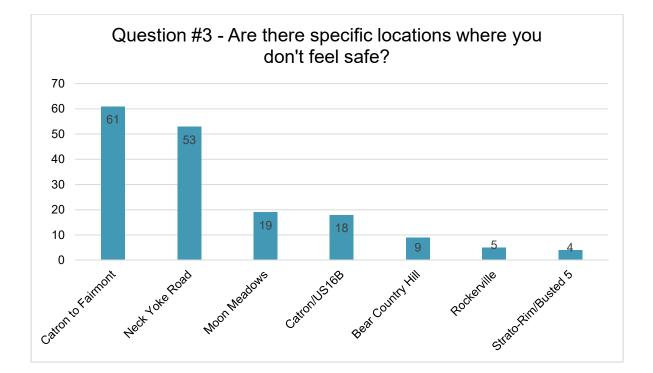


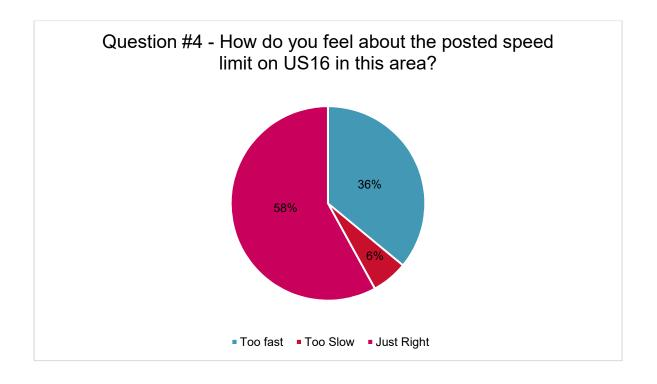
# **Commuter Surveys**

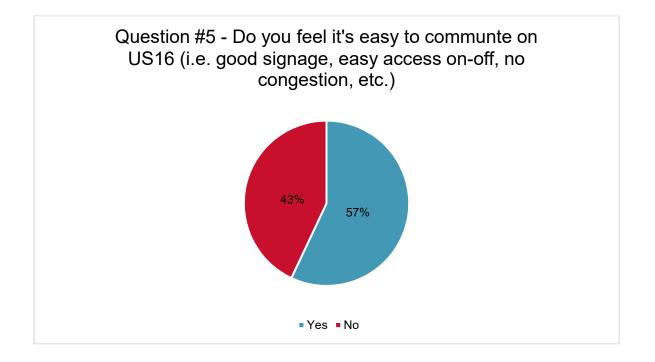
Commuter surveys were available to those who frequently use the corridor for their daily/weekly travels into and out of Rapid City. Commuter surveys were available in hardcopy format as well as on-line on the project website. Hardcopy surveys were available at the July 23<sup>rd</sup>, 2019 public meeting, August 20<sup>th</sup>, 2019 Mount Rushmore Road Group meeting, September 24<sup>th</sup>, 2019 Zion Lutheran/Calvary Christian Church Meeting, and in Hill City at the Chamber of Commerce/Visitors Center, City Hall, and Hill City Senior Center during the month of September. The on-line survey was available from July through early November 2019. A total of 68 hardcopy surveys were received and 132 on-line surveys were submitted via the project website. The commuter survey questions and a graphical summary of results are as follows:

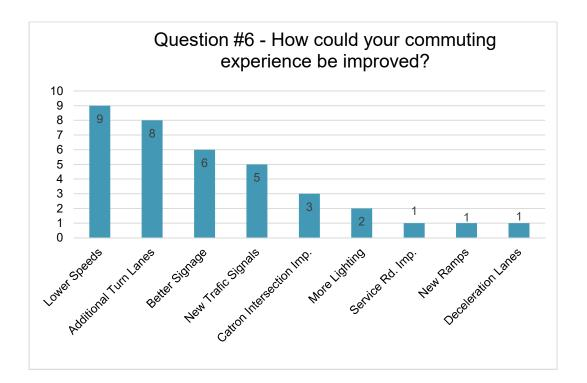


FSS

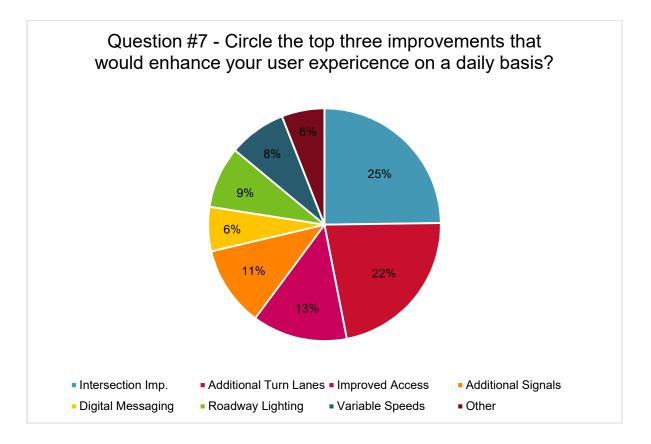


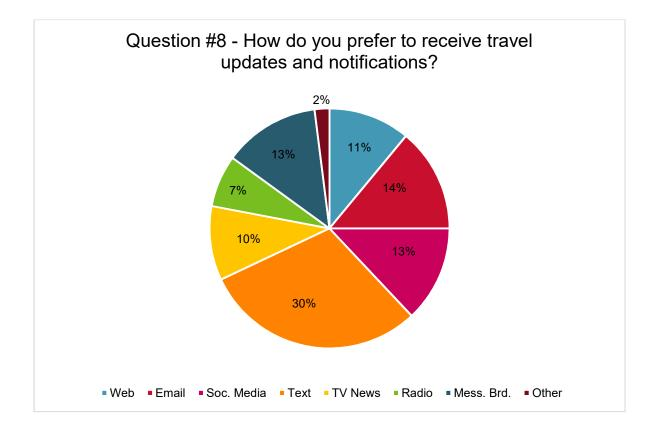














APPENDIX

Section 1 – Tourist Surveys

Section 2 – Commuter Surveys



Section 1

**Tourist Surveys** 

travel on US16 in this a b. Stopping at locations along the way route prior to travels? IS16 in this area before	
along the way route prior to travels?	c. Other
S16 in this area before	
	?
ing on US16 in this are	a?
the posted speed limit	on US16 in this area
b. Too slow	c. Just right
ence traveling on US16	be improved?
eceive travel updates a	Ind notifications?
2	
1	the posted speed limit b. Too slow to travel on US16 in th no congestion)? ence traveling on US16

Thank you for your input | Learn more at: www.us16corridor.com

## US16 RAPID CITY TO KEYSTONE WYE BRIDGE Tourists/Visitors Survey

CORRIDOR STUDY

US Highway 16

#### 1. Why did you choose to travel on US16 in this area? Circle One

Convenience/ Directness of travel b. Stopping at locations along the way c. Other

#### 2. Did you research your route prior to travels?

b. No

- 3. Have you traveled on US16 in this area before? a. Yes b. No
- 4. Did you feel safe traveling on US16 in this area?
- 5. How do you feel about the posted speed limit on US16 in this area?

a. Too fast

a. Yes

b. Too slow

- c. Just right
- 6. Did you feel it was easy to travel on US16 in this area (i.e. good signage, easy agcess on and off, no congestion)?



- 7. How could your experience traveling on US16 be improved?
  - NIA

8. How do you prefer to receive travel updates and notifications?

- b. Email
- c. Social Media
- d. Text
- e. TV news
- f. Radio
- g. Traveler Message Boards
- h. Other



**Tourists/Visitors Survey** 

- 1. Why did you choose to travel on US16 in this area? Circle One
  - a. Convenience/ Directness of travel

b. Stopping at locations along the way

d. all of these

- 2. Did you research your route prior to travels?
  - a. Yes b. No
- 3. Have you traveled on US16 in this area before?
- 4. Did you feel safe traveling on US16 in this area?
- 5. How do you feel about the posted speed limit on US16 in this area?
  - a. Too fast

b. Too slow

c. Just right

6. Did you feel it was easy to travel on US16 in this area (i.e. good signage, easy access on and off, no congestion)?



7. How could your experience traveling on US16 be improved?

- 8. How do you prefer to receive travel updates and notifications?
  - a. Website
  - b. Emaíl
  - c. Social Media
  - d. Text

e, TV news

f. Radio

g. Traveler Message Boards

h. Other

Thank you for your input | Learn more at: www.us16corridor.com

US Highway 16 CORRIDOR STUDY

#### US16 RAPID CITY TO KEYSTONE WYE BRIDGE

**Tourists/Visitors Survey** 

c. Other

1. Why did you choose to travel on US16 in this area? Circle One

a Convenience/ Directness of travel

a. Yes

b. Stopping at locations along the way

- 2. Did you research your route prior to travels? b No a. Yes
- 3. Have you traveled on US16 in this area before? b. No
- 4. Did you feel safe traveling on US16 in this area? a. Yes b. No
- 5. How do you feel about the posted speed limit on US16 in this area? a. Too fast b. Too slow c. Just right
- 6. Did you feel it was easy to travel on US16 in this area (i.e. good signage, easy access on and off, no congestion)?

(a. Yes) b. No

7. How could your experience traveling on US16 be improved?

- 8. How do you prefer to receive travel updates and notifications?
  - a. Website
  - b. Email

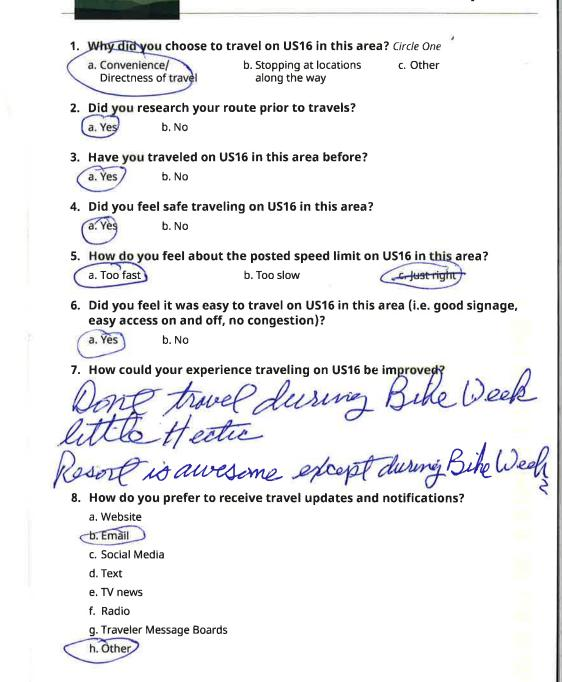
( 教)協士

- c. Social Media
- d. Text
- e. TV news
- f. Radio
- g. Traveler Message Boards
- h. Other

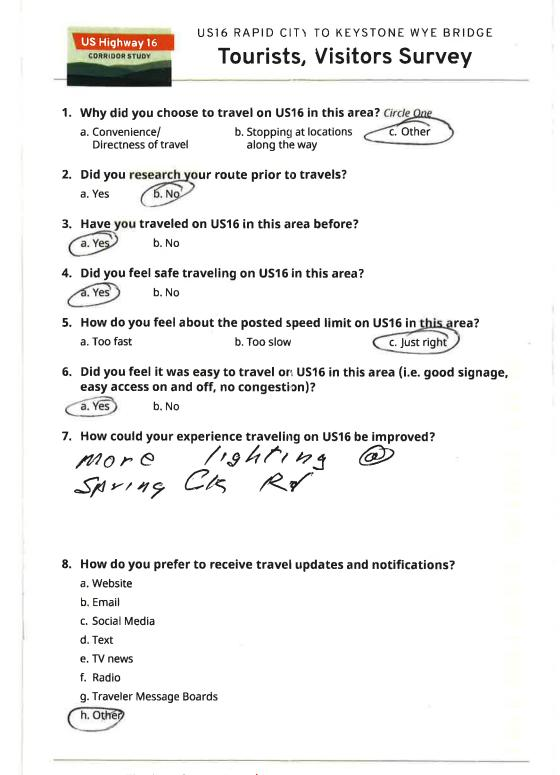
**Tourists/Visitors Survey** 

US Highway 16

CORRIDOR STUDY



Thank you for your input | Learn more at: www.us16corridor.com



Thank you for your input | Learn more at: www.us16corridor.com



**Tourists/Visitors Survey** 

- 1. Why did you choose to travel on US16 in this area? Circle One
  - a. Convenience/ Directness of travel

b. Stopping at locations c. Other along the way

- 2. Did you research your route prior to travels?
  - a. Yes b. No
- 3. Have you traveled on US16 in this area before?

a. Yes D. NO

4. Did you feel safe traveling on US16 in this area?



5. How do you feel about the posted speed limit on US16 in this area?

a. Too fast

b. Too slow

c. Just right

6. Did you feel it was easy to travel on US16 in this area (i.e. good signage, easy access on and off, no congestion)?

a. Yes b. No

7. How could your experience traveling on US16 be improved?

Turn laves,

b. No

8. How do you prefer to receive travel updates and notifications?

a.	Website
-	

1	b.Email	7
6	Druman	
-		

c. Social Media

d. Text

- e. TV news
- f. Radio
- g. Traveler Message Boards
- h. Other

# **Tourists/Visitors Survey**

- 1. Why did you choose to travel on US16 in this area? Circle One (b. Stopping at locations c. Other (a. convenience/
  - Directness of travel

US Highway 16

CORRIDOR STUDY

along the way

- 2. Did you research your route prior to travels? a.Yes b. No
- 3. Have you traveled on US16 in this area before?



4. Did you feel safe traveling on US16 in this area?



5. How do you feel about the posted speed limit on US16 in this area?

a. Too fast

b. Too slow

e. Just right

6. Did you feel it was easy to travel on US16 in this area (i.e. good signage, easy access on and off, no congestion)?



b. No

b. No

7. How could your experience traveling on US16 be improved?

8. How do you prefer to receive travel updates and notifications?

a. Website

b. Email

c. Social Media

d. Jext

e. TV news

- f. Radio
- g. Traveler Message Boards

h. Other

Thank you for your input | Learn more at: www.us16corridor.com

#### US16 RAPID CITY TO KEYSTONE WYE BRIDGE US Highway 16 **Tourists/Visitors Survey** CORRIDOR STUDY 1. Why did you choose to travel on US16 in this area? Circle One Convenience/ b. Stopping at locations c. Other a. Directness of travel along the way 2. Did you research your route prior to travels? a. Yes b. No 3. Have you traveled on US16 in this area before? a. Yes b. No 4. Did you feel safe traveling on US16 in this area? a. Yes b. No 5. How do you feel about the posted speed limit on US16 in this area? a. Too fast b. Too slow c. Just right 6. Did you feel it was easy to travel on US16 in this area (i.e. good signage, easy access on and off, no congestion)? a. Yes b. No 7. How could your experience traveling on US16 be improved? - More furn-around spots for people who miss their turn - better lighting on the highway - frontage roads 8. How do you prefer to receive travel updates and notifications? a. Website b. Email c. Social Media

Thank you for your input | Learn more at: www.us16corridor.com

d. Text e. TV news f. Radio

(h)Other

g. Traveler Message Boards

Google Map/GPS

**Tourists/Visitors Survey** 

1. Why did you choose to travel on US16 in this area? Circle One

a. Convenience/ Directness of travel

US Highway 16

CORRIDOR STUDY

b. Stopping at locations c. Other along the way

2. Did you research your route prior to travels?



- 3. Have you traveled on US16 in this area before?
- 4. Did you feel safe traveling on US16 in this area?

b. No

a. Yes

5. How do you feel about the posted speed limit on US16 in this area?

a. Too fast

b. Too slow

/ C. Just right

6. Did you feel it was easy to travel on US16 in this area (i.e. good signage, easy access on and off, no congestion)?

a. Yes b. No

7. How could your experience traveling on US16 be improved?

lanes

- 8. How do you prefer to receive travel updates and notifications?
  - a. Website
  - b Email
  - c. Social Media
  - d. Text
  - e. TV news
  - f. Radio
  - g. Traveler Message Boards
  - h. Other

## US16 RAPID CITY TO KEYSTONE WYE BRIDGE Tourists/Visitors Survey

US Highway 16 CORRIDOR STUDY

## 1. Why did you choose to travel on US16 in this area? Circle One

a. Convenience/ Directness of travel

b. Stopping at locations c. Other along the way

- 2. Did you research your route prior to travels? a. Yes b. No
- 3. Have you traveled on US16 in this area before?



b. No

- 4. Did you feel safe traveling on US16 in this area?
- 5. How do you feel about the posted speed limit on US16 in this area?

a. Too fast

b. Too slow

c. Just right

6. Did you feel it was easy to travel on US16 in this area (i.e. good signage, easy access on and off, no congestion)?



b. No

7. How could your experience traveling on US16 be improved?

8. How do you prefer to receive travel updates and notifications?

- a. Website
- b. Email

c. Social Media

d. Text

e. TV news

f. Radio

g. Traveler Message Boards

US Highway 16 corridor study

# **Tourists/Visitors Survey**

- 1. Why did you choose to travel on US16 in this area? Circle One
  - a. Convenience/
     Directness of travel

b. No

- b. Stopping at locations c. Other along the way
- 2. Did you research your route prior to travels?
- 3. Have you traveled on US16 in this area before? a. Yes b. No
- 4. Did you feel safe traveling on US16 in this area? a. Yes b. No
- 5. How do you feel about the posted speed limit on US16 in this area?

a. Too fast

a. Yes

- b. Too slow
  - c. Just right
- 6. Did you feel it was easy to travel on US16 in this area (i.e. good signage, easy access on and off, no congestion)?

a. Yes b. No

7. How could your experience traveling on US16 be improved?

- 8. How do you prefer to receive travel updates and notifications?
  - a. Website
  - b. Email
  - c. Social Media
  - d. Text
  - e. TV news
  - f. Radio
  - g. Traveler Message Boards

h. Other

motorcycliste

**Tourists/Visitors Survey** 

c. Other

#### 1. Why did you choose to travel on US16 in this area? Circle One

a. convenience/ Directness of travel

US Highway 16

CORRIDOR STUDY

b. Stopping at locations along the way

- 2. Did you research your route prior to travels? a. Yes (b. t)o
- 3. Have you traveled on US16 in this area before?



4. Did you feel safe traveling on US16 in this area?

b. No

- a. Yes
- 5. How do you feel about the posted speed limit on US16 in this area? a. Too fast b. Too slow c. Just right
- 6. Did you feel it was easy to travel on US16 in this area (i.e. good signage, easy access on and off, no congestion)?



7. How could your experience traveling on US16 be improved?

8. How do you prefer to receive travel updates and notifications?

- a. Website
- b. Email
- c. Social Media
- d. Text
- e. TV news
- f. Radio

g. Traveler Message Boards

From ND

c. Other

**Tourists/Visitors Survey** 

- 1. Why did you choose to travel on US16 in this area? Circle One
  - a. Convenience/ Directness of travel

US Highway 16

CORRIDOR STUDY

b.Stopping at locations along the way

- 2. Did you research your route prior to travels?
- 3. Have you traveled on US16 in this area before?
- 4. Did you feel safe traveling on US16 in this area?
   هُ: yes
   b. No
- 5. How do you feel about the posted speed limit on US16 in this area?
- a. Too fast b. Too slow CJust right Bont like furning on to US16 Scom 6. Did you feel it was easy to travel on US16 in this area (i.e. good signage, easy access on and off, no congestion)? (a) Yes b. No
- 7. How could your experience traveling on US16 be improved?

Solution for entering on USIG by Reptile Gudens for Safety

8. How do you prefer to receive travel updates and notifications?

(a) Website

b. Email

C. Social Media

d. Text

e. TV news

- f. Radio
- g. Traveler Message Boards
- h. Other



7. How could your experience traveling on US16 be improved?

8. How do you prefer to receive travel updates and notifications?

a. Website (b. Email) c. Social Media d. Text e. TV news f. Radio

g. Traveler Message Boards

**Tourists/Visitors Survey** 

1. Why did you choose to travel on US16 in this area? Circle One

a. Convenience/ Directness of travel

US Highway 16

CORRIDOR STUDY

b. Stopping at locations along the way



y vienchint

- 2. Did you research your route prior to travels? b. No a. Yes
- 3. Have you traveled on US16 in this area before? a. Yes b. No
- 4. Did you feel safe traveling on US16 in this area? a. Yes' b. No
- 5. How do you feel about the posted speed limit on US16 in this area? a. Too fast b. Too slow c. Just right)
- 6. Did you feel it was easy to travel on US16 in this area (i.e. good signage, easy access on and off, no congestion)?

(a. Yes) b. No

7. How could your experience traveling on US16 be improved?

like the way it is, however, daring the Stungis Ralley the road be comes hazando, due to the large number of motor ycles combined with tourists.

- 8. How do you prefer to receive travel updates and notifications?
- (a. Website
- b. Email

c. Social Media

d. Text

e.TV news

f. Radio

g. Traveler Message Boards

**Tourists/Visitors Survey** 

- 1. Why did you choose to travel on US16 in this area? Circle One
  - a. Convenience/ Directness of travel

US Highway 16

CORRIDOR STUDY

b. Stopping at locations c. Other along the way

- 2. Did you research your route prior to travels? b.No a. Yes
- 3. Have you traveled on US16 in this area before?



- 4. Did you feel safe traveling on US16 in this area? a, Yes b. No
- 5. How do you feel about the posted speed limit on US16 in this area?
- a. Too fast

b. Too slow

c. Just right

6. Did you feel it was easy to travel on US16 in this area (i.e. good signage, easy access on and off, no congestion)?

b.No a. Yes

7. How could your experience traveling on US16 be improved?

Better ease access in avelout of Stopping Locations

- 8. How do you prefer to receive travel updates and notifications?
  - a. Website b/Email

c. Social Media

d. Text

e. TV news

f. Radio

g. Traveler Message Boards

lapid read

**Tourists/Visitors Survey** 

- 1. Why did you choose to travel on US16 in this area? Circle One
  - a. Convenience/ Directness of travel

b. No

US Highway 16

CORRIDOR STUDY

b. Stopping at locations along the way

TAKING GRAND KIDS HOME

- 2. Did you research your route prior to travels?
- 3. Have you traveled on US16 in this area before?

a. Yes b. No

4. Did you feel safe traveling on US16 in this area?

b. No) STURGIS

5. How do you feel about the posted speed limit on US16 in this area?



a. Yes

a. Yes

b. Too slow

c. Just right

c. Other

6. Did you feel it was easy to travel on US16 in this area (i.e. good signage, easy access on and off, no congestion)?

a. Yes b. No

7. How could your experience traveling on US16 be improved?

8. How do you prefer to receive travel updates and notifications?

a. Website

b, Email

c. Social Media

d. Text

e. TV news

- f. Radio
- g. Traveler Message Boards
- h. Other

# Tourists/Visitors Survey

- 1. Why did you choose to travel on US16 in this area? Circle One
  - a. Convenience/ Directness of travel

US Highway 16

CORRIDOR STUDY

b. Stopping at locations along the way

c. Other Sturgis

- 2. Did you research your route prior to travels?
  - a. Yes (b. No
- 3. Have you traveled on US16 in this area before?

a. Yes b. No

4. Did you feel safe traveling on US16 in this area?

a. Yes b. No

- 5. How do you feel about the posted speed limit on US16 in this area?
- a. Too fast

b. Too slow

- c. Just right
- 6. Did you feel it was easy to travel on US16 in this area (i.e. good signage, easy access on and off, no congestion)?



b. No

How could your experience traveling on US16 be improved?

- 8. How do you prefer to receive travel updates and notifications?
  - a. Website

b. Email

c. social Media

d. Text

e. TV news

- f. Radio
- g. Traveler Message Boards

# **Tourists/Visitors Survey**

1. Why did you choose to travel on US16 in this area? Circle One

a Convenience/ Directness of travel

US Highway 16

CORRIDOR STUDY

b. Stopping at locations c. Other along the way

2. Did you research your route prior to travels?

a. Yes b. No

3. Have you traveled on US16 in this area before?

a. Yes b. No

4. Did you feel safe traveling on US16 in this area?

a. Yes b. No

5. How do you feel about the posted speed limit on US16 in this area?

a. Too fast

b. Too slow

on US16 in this area (i.e. good sign

c. Just right

6. Did you feel it was easy to travel on US16 in this area (i.e. good signage, easy access on and off, no congestion)?



7. How could your experience traveling on US16 be improved?

Perhaps a third have on hills For slower vehicles

8. How do you prefer to receive travel updates and notifications?

#### a. Website

- (b. Email)
- c. Social Media
- d. Text
- e. TV news
- f. Radio
- g. Traveler Message Boards
- h. Other

**Tourists/Visitors Survey** 

- 1. Why did you choose to travel on US16 in this area? Circle One
  - a. Convenience/ Directness of travel

b. No

a. Yes

US Highway 16

CORRIDOR STUDY

- b. Stopping at locations c. Other along the way
- 2. Did you research your route prior to travels?
- 3. Have you traveled on US16 in this area before?
- 4. Did you feel safe traveling on US16 in this area?
- 5. How do you feel about the posted speed limit on US16 in this area?

a. Too fast

b. Too slow

c. Just right

6. Did you feel it was easy to travel on US16 in this area (i.e. good signage, easy access on and off, no congestion)?

a. Yes b. No

7. How could your experience traveling on US16 be improved? Not SD much the highway but the drivers.

8. How do you prefer to receive travel updates and notifications?

- a. Website
- b. Email

c. Social Media

d. Text

- e. TV news
- f. Radio
- g. Traveler Message Boards
- h. Other

# US16 RAPID CITY TO KEYSTONE WYE BRIDGE Tourists/Visitors Survey

- Why did you choose to travel on US16 in this area? Circle One

   a. Convenience/ Directness of travel
   b. Stopping at locations
   c. Other Directness of travel
   b. Stopping at locations
   c. Other Directness of travel

   Did you research your route prior to travels?

   a. Yes
   b. No

   Have you traveled on US16 in this area before?

   a. Yes
   b. No

   Did you feel safe traveling on US16 in this area?

   a. Yes
   b. No

   How do you feel about the posted speed limit on US16 in this area?
- 5. How do you feel about the posted speed limit on US16 in this area? a. Too fast b. Too slow c. Just right
- 6. Did you feel it was easy to travel on US16 in this area (i.e. good signage, easy access on and off, no congestion)?
- 7. How could your experience traveling on US16 be improved?

8. How do you prefer to receive travel updates and notifications?

- a. Website
- b. Email

a. Yes

b. No

c. Social Media

US Highway 16

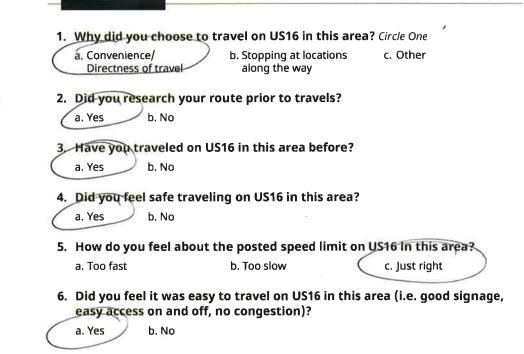
CORRIDOR STUDY

- d. Text
- e. TV news
- f. Radio
- g. Traveler Message Boards
- h. Other

Directness of travel       along the way         2. Did you research your route prior to travels?         a. Yes       b. No         3. Have you traveled on US16 in this area before?         a. Yes       b. No         4. Did you feel safe traveling on US16 in this area?         a. Yes       b. No         5. How do you feel about the posted speed limit on US16	rcle One Other
a. Convenience/ Directness of travel       b. Stopping at locations along the way         2. Did you research your route prior to travels?         a. Yes       b. No         3. Have you traveled on US16 in this area before?         a. Yes       b. No         4. Did you feel safe traveling on US16 in this area?         a. Yes       b. No         5. How do you feel about the posted speed limit on US16	
Directness of travel       along the way         2. Did you research your route prior to travels?         a. Yes       b. No         3. Have you traveled on US16 in this area before?         a. Yes       b. No         4. Did you feel safe traveling on US16 in this area?         a. Yes       b. No         5. How do you feel about the posted speed limit on US16	. Other
<ul> <li>a. Yes</li> <li>b. No</li> <li>3. Have you traveled on US16 in this area before?</li> <li>a. Yes</li> <li>b. No</li> <li>4. Did you feel safe traveling on US16 in this area?</li> <li>a. Yes</li> <li>b. No</li> <li>5. How do you feel about the posted speed limit on US16</li> </ul>	
<ul> <li>a. Yes</li> <li>b. No</li> <li>4. Did you feel safe traveling on US16 in this area?</li> <li>a. Yes</li> <li>b. No</li> <li>5. How do you feel about the posted speed limit on US1</li> </ul>	
<ul> <li>4. Did you feel safe traveling on US16 in this area?</li> <li>a. Yes</li> <li>b. No</li> <li>5. How do you feel about the posted speed limit on US1</li> </ul>	
a. Yes b. No 5. How do you feel about the posted speed limit on US	
	fin this area?
	Just right
<ul> <li>6. Did you feel it was easy to travel on US16 in this area easy access on and off, no congestion)?</li> <li>a. Yes</li> <li>b. No</li> </ul>	ı (i.e. good signage,
7. How could your experience traveling on US16 be imp	proved?
8. How do you prefer to receive travel updates and not	

a. Website
b. Email
c. Social Media
d. Text
e. TV news
f. Radio
g. Traveler Message Boards
h. Other 💧 💧
1 Brav
Docan

# **Tourists/Visitors Survey**



7. How could your experience traveling on US16 be improved?

- 8. How do you prefer to receive travel updates and notifications?
  - a. Website
  - b. Email
  - c. Social Media

US Highway 16

CORRIDOR STUDY

- d. Text
- e. TV news
- f. Radio
- g. Traveler Message Boards
- h. Other

Thank you for your input | Learn more at: www.us16corridor.com



**Tourists/Visitors Survey** 

- 1. Why did you choose to travel on US16 in this area? Circle One
- a. Convenience/ Directness of travel

b. Stopping at locations along the way c. Other

- 2. Did you research your route prior to travels?
- 3. Have you traveled on US16 in this area before? a. Yes u b. No
- **4. Did you feel safe traveling on US16 in this area?**
- 5. How do you feel about the posted speed limit on US16 in this area?
   a. Too fast
   b. Too slow

   c. Just right
- 6. Did you feel it was easy to travel on US16 in this area (i.e. good signage, easy access on and off, no congestion)?
  va. Yes
  b. No
- 7. How could your experience traveling on US16 be improved?

8. How do you prefer to receive travel updates and notifications?

- a. Website
- b. Email

c. Social Media

- d. Text
- e. TV news
- f. Radio
- g. Traveler Message Boards
- h. Other

**Tourists/Visitors Survey** 

- 1. Why did you choose to travel on US16 in this area? Circle One
  - a. Convenience/ Directness of travel

US Highway 16

CORRIDOR STUDY

b. stopping at locations along the way

2. Did you research your route prior to travels?

(b)No a. Yes

3. Have you traveled on US16 in this area before?

(a) Yes b. No

4. Did you feel safe traveling on US16 in this area?

b. No

a.) Yes

5. How do you feel about the posted speed limit on US16 in this area?

a. Too fast

b. Too slow

c. Just right

c. Other

6. Did you feel it was easy to travel on US16 in this area (i.e. good signage, easy access on and off, no congestion)?

/a. Yes b. No

7. How could your experience traveling on US16 be improved? NONE

8. How do you prefer to receive travel updates and notifications?

a. Website b.Email c. Social Media

d. Text

e. TV news

- f. Radio
- g. Traveler Message Boards
- h. Other



## **US16 RAPID CITY TO KEYSTONE WYE BRIDGE Tourists/Visitors Survey**

- 1. Why did you choose to travel on US16 in this area? Circle One c. Other
  - a. Convenience/ Directness of travel

b. Stopping at locations along the way

- 2. Did you research your route prior to travels? a. Yes b.No
- 3. Have you traveled on US16 in this area before?
  - a. Yes b. No
- 4. Did you feel safe traveling on US16 in this area? a. ¥es b. No
- 5. How do you feel about the posted speed limit on US16 in this area?
  - a. Too fast

b. Too slow

c. Just right

6. Did you feel it was easy to travel on US16 in this area (i.e. good signage, easy access on and off, no congestion)?

D. No a. Yes

7. How could your experience traveling on US16 be improved?

more speed linit signs Caution signs for sturgis ie) witch your blind spots

- 8. How do you prefer to receive travel updates and notifications?
  - a. Website
  - b. Email

c. Social Media

- (d.) ext
- e. TV news
- f. Radio
- g. Traveler Message Boards
- h. Other



# **Tourists/Visitors Survey**

c. Other

- 1. Why did you choose to travel on US16 in this area? Circle One
  - a. Convenience/ Directness of travel

b. Stopping at locations along the way

- 2. Did you research your route prior to travels? a. Yes b. No
- 3. Have you traveled on US16 in this area before? a. Yes b. No
- 4. Did you feel safe traveling on US16 in this area? a. Yes b. No
- 5. How do you feel about the posted speed limit on US16 in this area? a. Too fast b. Too slow c. Just right
- 6. Did you feel it was easy to travel on US16 in this area (i.e. good signage, easy access on and off, no congestion)?

a. Yes b. No

7. How could your experience traveling on US16 be improved?

Ilis a good highway with good visibility. Ve vere here during Sturgis and despite the motorcycle tafficit was still very smooth driving

8. How do you prefer to receive travel updates and notifications?

b. Email

- c. Social Media
- d. Text
- e. TV news
- f. Radio
- g. Traveler Message Boards
- h. Other

# **Tourists/Visitors Survey**

- 1. Why did you choose to travel on US16 in this area? Circle One
  - a. Convenience/ Directness of travel

US Highway 16

CORRIDOR STUDY

b. Stopping at locations along the way



- 2. Did you research your route prior to travels? (a. Yes) b. No
- 3. Have you traveled on US16 in this area before?
- 4. Did you feel safe traveling on US16 in this area?
- 5. How do you feel about the posted speed limit on US16 in this area?

a. Too fast

b. Too slow

c. Just right

6. Did you feel it was easy to travel on US16 in this area (i.e. good signage, easy access on and off, no congestion)?



7. How could your experience traveling on US16 be improved?

8. How do you prefer to receive travel updates and notifications?

a. Website
b. Email
c. Social Media

d. Text

- e. TV news
- f. Radio
- g. Traveler Message Boards
- h. Other



1. Why did you choose to travel on US16 in this area? Circle One

a Convenience/ Directness of travel

US Highway 16

CORRIDOR STUDY

b. Stopping at locations along the way

- 2. Did you research your route prior to travels? a ves b. No
- 3. Have you traveled on US16 in this area before?
- 4. Did you feel safe traveling on US16 in this area? a. Yes b. No
- 5. How do you feel about the posted speed limit on US16 in this area?

a. Too fast

b. Too slow

Just right

c. Other

6. Did you feel it was easy to travel on US16 in this area (i.e. good signage, easy access on and off, no congestion)?

a(Yes) b. No

7. How could your experience traveling on US16 be improved? 5 low core down + put more prooperation

- 8. How do you prefer to receive travel updates and notifications?
  - a, Website b. Email c. Social Media d. Text e. TV news
  - e. Iv neve
  - f. Radio
  - g. Traveler Message Boards
  - h. Other

**Tourists/Visitors Survey** 

- 1. Why did you choose to travel on US16 in this area? Circle One
  - a. Convenience/ Directness of travel

US Highway 16

CORRIDOR STUDY

b. Stopping at locations along the way

- c. Other
- 2. Did you research your route prior to travels?
  - a. Yes (b. No)
- 3. Have you traveled on US16 in this area before?



a. Yes

b. No

- 4. Did you feel safe traveling on US16 in this area?
- 5. How do you feel about the posted speed limit on US16 in this area? a. Too fast b. Too slow c. Just right
- 6. Did you feel it was easy to travel on US16 in this area (i.e. good signage, easy access on and off, no congestion)?

a. Yes (b. No

7. How could your experience traveling on US16 be improved?

eplif ramps

8. How do you prefer to receive travel updates and notifications?

a. Website

b. Email

c. Social Media

d. Text

e. TV news

f. Radio

g. Traveler Message Boards

**Tourists/Visitors Survey** 

- 1. Why did you choose to travel on US16 in this area? Circle One
  - a. Convenience/ Directness of travel

US Highway 16

CORRIDOR STUDY

b. Stopping at locations along the way

2. Did you research your route prior to travels?



3. Have you traveled on US16 in this area before?



4. Did you feel safe traveling on US16 in this area?



5. How do you feel about the posted speed limit on US16 in this area?

a. Too fast

b. Too slow

c. Just right

c. Other

6. Did you feel it was easy to travel on US16 in this area (i.e. good signage, easy access on and off, no congestion)?



7. How could your experience traveling on US16 be improved?

- 8. How do you prefer to receive travel updates and notifications?
  - a. Website
  - b. Email

c. Social Media

d. Text

e. TV news

- f. Radio
- g. Traveler Message Boards

# **Tourists/Visitors Survey**

1. Why did you choose to travel on US16 in this area? Circle One a. Convenience/ b. Stopping at locations c. Other Directness of travel along the way 2. Did you research your route prior to travels? a. Yes b. No 3. Have you traveled on US16 in this area before? b. No a. Yes 4. Did you feel safe traveling on US16 in this area? a. Yes b. No 5. How do you feel about the posted speed limit on US16 in this area? a. Too fast b. Too slow c. Just right 6. Did you feel it was easy to travel on US16 in this area (i.e. good signage,

6. Did you feel it was easy to travel on US16 in this area (i.e. good signage, easy access on and off, no congestion)?

a. Yes b. No

US Highway 16

CORRIDOR STUDY

7. How could your experience traveling on US16 be improved?

II was smooth

8. How do you prefer to receive travel updates and notifications?

- a. Website
- b. Email
- c. Social Media
- d. Text
- e. TV news
- f. Radio
- g. Traveler Message Boards
- h. Other



4. Did you feel safe traveling on US16 in this area?

b. No

5. How do you feel about the posted speed limit on US16 in this area?

a. Too fast

a. Yes

b. Too slow

c. Just right

6. Did you feel it was easy to travel on US16 in this area (i.e. good signage, easy access on and off, no congestion)?



7. How could your experience traveling on US16 be improved?

- 8. How do you prefer to receive travel updates and notifications?
- a. Website
- b. Email
- c. Social Media
- d. Text
- e. TV news
- f. Radio
- g. Traveler Message Boards
- h. Other

**Tourists/Visitors Survey** 

- 1. Why did you choose to travel on US16 in this area? Circle One
  - a. Convenience/ Directness of travel

US Highway 16

CORRIDOR STUDY

b. Stopping at locations c. Other along the way

2. Did you research your route prior to travels?

a. Yes b. No

- 3. Have you traveled on US16 in this area before?
  - a. Yes b. No
- 4. Did you feel safe traveling on US16 in this area?

a. Yes b. No

- 5. How do you feel about the posted speed limit on US16 in this area?
  - a. Too fast

b. Too slow

🤆 Just right

- 6. Did you feel it was easy to travel on US16 in this area (i.e. good signage, easy access on and off, no congestion)?
- 7. How could your experience traveling on US16 be improved?

8. How do you prefer to receive travel updates and notifications?

- a. Website
- b Email
- c. Social Media
- d. Text
- e. TV news
- f. Radio
- g. Traveler Message Boards
- h. Other

			2
. Why did yo	ou choose	to travel on US16 in this a	area? Circle One
a. Convenier Directness	,	b. Stopping at locations along the way	c. Other
. Did you re	search yo	ur route prior to travels?	
a. Yes	b. No		
Have you t	raveled o	n US16 in this area before	.2
a. Yes	b. No 2		•
	el safe tra	veling on US16 in this are	a?
a. Yes	b. No		
. How do yo	u feel abo	ut the posted speed limit	on US16 in this area?
a. Too fast		b. Too slow	c. Just right
		asy to travel on US16 in th off, no congestion)?	nis area (i.e. good signage,
. Univ novid			1
		erience traveling on US16	be improved?
20 4	ugg	esterne	

b. Email

c. Social Media

d. Text

e. TV news

f. Radio

g. Traveler Message Boards

Tourists/Visitors Survey

- 1. Why did you choose to travel on US16 in this area? Circle One a. Convenience/ c. Other
  - Directness of travel

US Highway 16

CORRIDOR STUDY

(b) Stopping at locations along the way

- 2. Did you research your route prior to travels? a. Yes b. No
- 3. Have you traveled on US16 in this area before?



- 4. Did you feel safe traveling on US16 in this area? a. Yes b. No
- 5. How do you feel about the posted speed limit on US16 in this area? a. Too fast b. Too slow (c. just right
- 6. Did you feel it was easy to travel on US16 in this area (i.e. good signage, easy access on and off, no congestion)?

(a.)Yes b. No

7. How could your experience traveling on US16 be improved?

Some type of signs to help When pulling out of place like stoplight.

- 8. How do you prefer to receive travel updates and notifications?
  - a, Website
  - b.Email
  - c. Social Media
  - d. Text
  - e. TV news
  - f. Radio
  - g. Traveler Message Boards
  - h. Other

#### US16 RAPID CITY TO KEYSTONE WYE BRIDGE US Highway 16 **Tourists/Visitors Survey** CORRIDOR STUDY 1. Why did you choose to travel on US16 in this area? Circle One a. Convenience/ b. Stopping at locations c. Other Directness of travel along the way 2. Did you research your route prior to travels? a. Yes b.NO 3. Have you traveled on US16 in this area before? b. No a. Yes 4. Did you feel safe traveling on US16 in this area? a. Yes b. No 5. How do you feel about the posted speed limit on US16 in this area? a. Too fast b. Too slow c. Just right

6. Did you feel it was easy to travel on US16 in this area (i.e. good signage, easy access on and off, no congestion)?

b. No

7. How could your experience traveling on US16 be improved?

More Sas Stations

8. How do you prefer to receive travel updates and notifications?

a. Website

b.Email

a. Yes

c. Social Media

d. Text

e. TV news

f.)Radio

g. Traveler Message Boards

h. Other

## **Tourists/Visitors Survey**

c. Other

1. Why did you choose to travel on US16 in this area? Circle One

a. Opnvenience/ Directness of travel

US Highway 16

CORRIDOR STUDY

b. Stopping at locations along the way

- 2. Did you research your route prior to travels?
- 3. Have you traveled on US16 in this area before?

(a. Yes) b. No

b. No

a. Yes

- 4. Did you feel safe traveling on US16 in this area?
- 5. How do you feel about the posted speed limit on US16 in this area? a. Too fast c. Just right
- 6. Did you feel it was easy to travel on US16 in this area (i.e. good signage, easy access on and off, no congestion)?

(a. Yes b. No

7. How could your experience traveling on US16 be improved?

Reflective center mounds for doshoof center line. Helps in the night time Rain.

- 8. How do you prefer to receive travel updates and notifications?
  - a. Website

b. Email

c. Social Media

d. Text

e. TV news

- f. Radio
- g. Traveler Message Boards

h. Other

# **Tourists/Visitors Survey**

c. Other

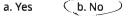
- 1. Why did you choose to travel on US16 in this area? Circle One
  - a. Convenience/ Directness of travel

US Highway 16

CORRIDOR STUDY

b. Stopping at locations

2. Did you research your route prior to travels?



3. Have you traveled on US16 in this area before?

a. Yes (b. No)

4. Did you feel safe traveling on US16 in this area?



- 5. How do you feel about the posted speed limit on US16 in this area?
- 6. Did you feel it was easy to travel on US16 in this area (i.e. good signage, easy access on and off, no congestion)?

a. Yes b. No

7. How could your experience traveling on US16 be improved?

RONDO WERE WELL MARINTAILSED, WOULD LANSIDER MORE GPRED SIGNAGE THROUGH ROWTE

- 8. How do you prefer to receive travel updates and notifications?
- a. Website
- b. Email
- c. Social Media
- d. Text
- e. TV news
- f. Radio
- g. Traveler Message Boards
- h. Other

# US Highway 16 CORRIDOR STUDY

## US16 RAPID CITY TO KEYSTONE WYE BRIDGE

**Tourists/Visitors Survey** 

- 1. Why did you choose to travel on US16 in this area? Circle One
  - a. Convenience/ Directness of travel

b. Stopping at locations c. Other along the way

2. Did you research your route prior to travels?

b. No

- 3. Have you traveled on US16 in this area before?
- 4. Did you feel safe traveling on US16 in this area?a. Yesb. No
- 5. How do you feel about the posted speed limit on US16 in this area?

a. Too fast

a. Yes

b. Too slow

c. Just right

6. Did you feel it was easy to travel on US16 in this area (i.e. good signage, easy access on and off, no congestion)?

a. Yes b. No

7. How could your experience traveling on US16 be improved?

# N/A

8. How do you prefer to receive travel updates and notifications?

- a. Website
- (b.)Email
- c. Social Media
- Text
- e. TV news
- f. Radio
- g. Traveler Message Boards
- h. Other

#### US16 RAPID CITY TO KEYSTONE WYE BRIDGE US Highway 16 **Tourists/Visitors Survey** CORRIDOR STUDY 1. Why did you choose to travel on US16 in this area? Circle One b, Stopping at locations c. Other a. Convenience/ Directness of travel along the way 2. Did you research your route prior to travels? a. Yes b. No 3. Have you traveled on US16 in this area before? b. No a. Yes Did you feel safe traveling on US16 in this area? b. No a. Yes 5. How do you feel about the posted speed limit on US16 in this area? b. Too slow c. Just right a. Too fast 6. Did you feel it was easy to travel on US16 in this area (i.e. good signage, easy access on and off, no congestion)? b. No a. Yeş/ 7. How could your experience traveling on US16 be improved? Better exit onto USUE From Raphle Gardens

- 8. How do you prefer to receive travel updates and notifications?
  - a. Website

b. Email

C. Social Media

d. Text

e. TV news

f. Radio

g. Traveler Message Boards

Thank you for your input | Learn more at: www.us16corridor.com

## **Tourists/Visitors Survey**

- 1. Why did you choose to travel on US16 in this area? Circle One
  - a. Convenience/ Directness of travel

US Highway 16

CORRIDOR STUDY

b. Stopping at locations c. Other along the way

- 2. Did you research your route prior to travels?
- 3. Have you traveled on US16 in this area before?
- 4. Did you feel safe traveling on US16 in this area?
- 5. How do you feel about the posted speed limit on US16 in this area? a. Too fast b. Too slow c. Just right
- 6. Did you feel it was easy to travel on US16 in this area (i.e. good signage, easy access on and off, no congestion)?



7. How could your experience traveling on US16 be improved?

- 8. How do you prefer to receive travel updates and notifications?
  - b. Email
  - c. Social Media
  - d. Text
  - e. TV news
  - f. Radio
  - g. Traveler Message Boards
  - h. Other



**Tourists/Visitors Survey** 

- 1. Why did you choose to travel on US16 in this area? Circle One
  - a. Convenience/ Directness of travel

b. stopping at locations c. Other along the way

- 2. Did you research your route prior to travels? a. Yes b. No
- 3. Have you traveled on US16 in this area before?
- 4. Did you feel safe traveling on US16 in this area? a. Yes b. No
- 5. How do you feel about the posted speed limit on US16 in this area?

a. Too fast

b. Too slow

c. Just right)

6. Did you feel it was easy to travel on US16 in this area (i.e. good signage, easy-access on and off, no congestion)?

a. Yes b. No

7. How could your experience traveling on US16 be improved?

8. How do you prefer to receive travel updates and notifications?

- a. Website
- b. Email
- c. Social Media
- d. Text
- e. TV news
- f. Radio
- g. Traveler Message Boards

## US16 RAPID CITY TO KEYSTONE WYE BRIDGE **Tourists/Visitors Survey**

c. Other

c. Just right

1. Why did you choose to travel on US16 in this area? Circle One

a. Convenience/ Directness of travel

US Highway 16

CORRIDOR STUDY

b. stopping at locations along the way

2. Did you research your route prior to travels?

b. No

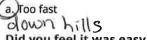
3. Have you traveled on US16 in this area before?



a. Yes

- 4. Did you feel safe traveling on US16 in this area? a. yes b. No
- 5. How do you feel about the posted speed limit on US16 in this area?

(b. Joo slow



->to-for trucks uphills 6. Did you feel it was easy to travel on US16 in this area (i.e. good signage, easy access on and off, no congestion)?



7. How could your experience traveling on US16 be improved?

8. How do you prefer to receive travel updates and notifications?

a. Website

(b.) Email

c. Social Media

d. Text

e. TV news

- f. Radio
- g. Traveler Message Boards

#### US16 RAPID CITY TO KEYSTONE WYE BRIDGE US Highway 16 **Tourists/Visitors Survey** CORRIDOR STUDY 1. Why did you choose to travel on US16 in this area? Circle One (a. Convenience/ b. Stopping at locations c. Other Directness of travel along the way 2. Did you research your route prior to travels? a. Yes b. No 3. Have you traveled on US16 in this area before? Q. Yes b. No 4. Did you feel safe traveling on US16 in this area? (a. Yes b. No 5. How do you feel about the posted speed limit on US16 in this area? a. Too fast b. Too slow C. Just right 6. Did you feel it was easy to travel on US16 in this area (i.e. good signage, easy access on and off, no congestion)? a. Yes b. No 7. How could your experience traveling on US16 be improved? north of Rockerville, more dedicated turning lanes instead of crossi 8. How do you prefer to receive travel updates and notifications? Vebsite Ch. Brnail c. Social Media d. Jext e. TV news

- f. Radio
- g. Traveler Message Boards
- h. Other

#### US16 RAPID CITY TO KEYSTONE WYE BRIDGE US Highway 16 **Tourists/Visitors Survey** CORRIDOR STUDY 1. Why did you choose to travel on US16 in this area? Circle One a. Convenience/ b. Stopping at locations c. Other Directness of travel along the way 2. Did you research your route prior to travels? a. Yes b. No 3. Have you traveled on US16 in this area before? b. No a. Yes 4. Did you feel safe traveling on US16 in this area? Yes b. No 5. How do you feel about the posted speed limit on US16 in this area? a. Too fast b. Too slow c. Just right 6. Did you feel it was easy to travel on US16 in this area (i.e. good signage, easy access on and off, no congestion)? a. Yes b. No 7. How could your experience traveling on US16 be improved? light sequencina to Rapid ( Closer \$ Lights Sr allow opping them for the side 8. How do you prefer to receive travel updates and notifications? a. Website b. Email c. Social Media d. Text e. TV news (f) Radio g. Traveler Message Boards

## US16 RAPID CITY TO KEYSTONE WYE BRIDGE Tourists/Visitors Survey

- 1. Why did you choose to travel on US16 in this area? Circle One
  - a. Convenience/ Directness of travel

US Highway 16

CORRIDOR STUDY

b. Stopping at locations along the way

- c. Other
- 2. Did you research your route prior to travels?
  - a. Yes b. No
- 3. Have you traveled on US16 in this area before?
- 4. Did you feel safe traveling on US16 in this area?
- 5. How do you feel about the posted speed limit on US16 in this area?
   a. Too fast
   b. Too slow
   c. Just right
- 6. Did you feel it was easy to travel on US16 in this area (i.e. good signage, easy access on and off, no congestion)?

a. Yes b. No

7. How could your experience traveling on US16 be improved?

- 8. How do you prefer to receive travel updates and notifications?
  - a. Website
  - b. Email
  - c. Social Media

d. Text

- e. TV news
- f. Radio
- g. Traveler Message Boards
- h. Other

# **Tourists/Visitors Survey**

1. Why did you choose to travel on US16 in this area? Circle One

a. Convenience/ Directness of travel

**US Highway 16** 

CORRIDOR STUDY

b. Stopping at locations along the way

2. Did you research your route prior to travels?

a. Yes b. No

3. Have you traveled on US16 in this area before?

a. Yes b.No

4. Did you feel safe traveling on US16 in this area?

a. Yes

5. How do you feel about the posted speed limit on US16 in this area?

a. Too fast

b. Too slow

(c. Just right

c. Other

6. Did you feel it was easy to travel on US16 in this area (i.e. good signage, easy access on and off, no congestion)?



b. No

b. No

7. How could your experience traveling on US16 be improved?

None

8. How do you prefer to receive travel updates and notifications?

- a. Website
- b. Email
- c. Social Media
- d. Text
- e. TV news
- f. Radio
- g. Traveler Message Boards

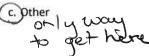
hOther

# US Highway 16 CORRIDOR STUDY

## **US16 RAPID CITY TO KEYSTONE WYE BRIDGE Tourists/Visitors Survey**

- 1. Why did you choose to travel on US16 in this area? Circle One
  - a. Convenience/ Directness of travel

b. Stopping at locations along the way



- 2. Did you research your route prior to travels? a. Yes 6. NO
- 3. Have you traveled on US16 in this area before?



- 4. Did you feel safe traveling on US16 in this area? e Yes b. No
- 5. How do you feel about the posted speed limit on US16 in this area?

a. Too fast

b. Too slow

c. Just right

6. Did you feel it was easy to travel on US16 in this area (i.e. good signage, easy access on and off, no congestion)?



7. How could your experience traveling on US16 be improved?

8. How do you prefer to receive travel updates and notifications?



c. Social Media

d. Text

e. TV news

- f. Radio
- g. Traveler Message Boards
- h. Other

# **Tourists/Visitors Survey**

- 1. Why did you choose to travel on US16 in this area? Circle One
  - a. Convenience/ Directness of travel

US Highway 16

CORRIDOR STUDY

b. Stopping at locations c. Other along the way

2. Did you research your route prior to travels?

a. Yes b. No

- 3. Have you traveled on US16 in this area before? (a. Yes) b. No
- 4. Did you feel safe traveling on US16 in this area?



5. How do you feel about the posted speed limit on US16 in this area?

a. Too fast

b. Too slow

c. Just right

6. Did you feel it was easy to travel on US16 in this area (i.e. good signage, easy access on and off, no congestion)?



7. How could your experience traveling on US16 be improved?

Good as is

8. How do you prefer to receive travel updates and notifications?



d. Text

e. TV news

- f. Radio
- g. Traveler Message Boards
- h. Other

US16 RAPID CITY TO KEYSTONE WYE BRIDGE **US Highway 16 Tourists/Visitors Survey** CORRIDOR STUDY 400 1. Why did you choose to travel on US16 in this area? Circle One a. Convenience/ b. Stopping at locations c. Other Pip Directness of travel along the way 2. Did you research your route prior to travels? intoxicated. b. No/ a. Yes 3. Have you traveled on US16 in this area before? b. No a. Yes 4. Did you feel safe traveling on US16 in this area? preared a. Yes b. No/ 5. How do you feel about the posted speed limit on US16 in this area? C. Just right a. Too fast b. Too slow بنے 6. Did you feel it was easy to travel on US16 in this area (i.e. good signage, guestia easy access on and off, no congestion)? として a. Yes b. No How could your experience traveling on US16 be improved? **L**BA ating 8. How do you prefer to receive travel updates and notifications? z a. Website b. Email c. Social Media ins. sted d. Text e. TV news f. Radio g. Traveler Message Boards h. Other

## usi6 rapid city to keystone wye bridge Tourists/Visitors Survey

1. Why did you choose to travel on US16 in this area? Circle One

a. Convenience/ Directness of travel

**US Highway 16** 

CORRIDOR STUDY

b. Stopping at locations c. Other along the way

2. Did you research your route prior to travels?



- 3. Have you traveled on US16 in this area before?
- 4. Did you feel safe traveling on US16 in this area?
- 5. How do you feel about the posted speed limit on US16 in this area? a. Too fast b. Too slow c. Just right
- 6. Did you feel it was easy to travel on US16 in this area (i.e. good signage, easy access on and off, no congestion)?



7. How could your experience traveling on US16 be improved?

8. How do you prefer to receive travel updates and notifications?

- a. Website
- b. Email
- c. Social Media

d. Text

- e. TV news
- f. Radio
- g. Traveler Message Boards
- h. Other

## US16 RAPID CITY TO KEYSTONE WYE BRIDGE Tourists/Visitors Survey

c. Other

- 1. Why did you choose to travel on US16 in this area? Circle One
  - O. Convenience/ Directness of travel

US Highway 16

CORRIDOR STUDY

b. stopping at locations along the way

- 2. Did you research your route prior to travels?
- 3. Have you traveled on US16 in this area before?
- 4. Did you feel safe traveling on US16 in this area?
- 5. How do you feel about the posted speed limit on US16 in this area? a. Too fast b. Too slow (c.) ust right
- 6. Did you feel it was easy to travel on US16 in this area (i.e. good signage, easy access on and off, no congestion)?
   (a) Yes
   b. No
- 7. How could your experience traveling on US16 be improved?

- 8. How do you prefer to receive travel updates and notifications?
  - Website
  - b. Email
  - c. Social Media
  - d. Text
  - e. TV news
  - f. Radio
  - g. Traveler Message Boards
  - h. Other

## **Tourists/Visitors Survey**

1. Why did you choose to travel on US16 in this area? Circle One

a. Convenience/ Directness of travel

US Highway 16

CORRIDOR STUDY

 b. Stopping at locations along the way

- 2. Did you research your route prior to travels?
  - a. Yes b. No
- 3. Have you traveled on US16 in this area before?
  - a. Yes (b. No)
- 4. Did you feel safe traveling on US16 in this area?



5. How do you feel about the posted speed limit on US16 in this area?

a. Too fast

b. Too slow

c. Just right

c. Other

6. Did you feel it was easy to travel on US16 in this area (i.e. good signage, easy access on and off, no congestion)?

a. Yes b. No

7. How could your experience traveling on US16 be improved?

Numericous billboards a little distracting

- 8. How do you prefer to receive travel updates and notifications?
  - a. Website
  - b. Email
  - c. Social Media
  - d. Text
  - e. TV news
  - f. Radio
  - g. Traveler Message Boards
  - h. Other

#### US16 RAPID CITY TO KEYSTONE WYE BRIDGE US Highway 16 **Tourists/Visitors Survey** CORRIDOR STUDY 1. Why did you choose to travel on US16 in this area? Circle One a. Convenience/ b. Stopping at locations c. Other Directness of travel along the way 2. Did you research your route prior to travels? . Yes b. No 3. Have you traveled on US16 in this area before? a. Yes (b. No/ 4. Did you feel safe traveling on US16 in this area? a. Yes b. No 5. How do you feel about the posted speed limit on US16 in this area? a. Too fast b. Too slow (. Just right) 6. Did you feel it was easy to travel on US16 in this area (i.e. good signage, easy access on and off, no congestion)? a. Yes b. No 7. How could your experience traveling on US16 be improved? NA

8. How do you prefer to receive travel updates and notifications?

a. Website b. Èmail c. Social Media d. Text e. TV news f. Radio g. Traveler Message Boards h. Other

Louds are Sol

### US Highway 16 CORRIDOR STUDY

#### US16 RAPID CITY TO KEYSTONE WYE BRIDGE

**Tourists/Visitors Survey** 

1. Why did you choose to travel on US16 in this area? Circle One (a. Convenience/ c. Other

Directness of travel

b. Stopping at locations along the way

- 2. Did you research your route prior to travels? a. Yes b. No
- 3. Have you traveled on US16 in this area before? Warn turn of to M- R's Coming W b. No a. Yes
- 4. Did you feel safe traveling on US16 in this area? a. Yes b. No
- 5. How do you feel about the posted speed limit on US16 in this area?

a. Too fast

b. Too slow

5100 down

c. Just right 6. Did you feel it was easy to travel on US16 in this area (i.e. good signage,

by bridge

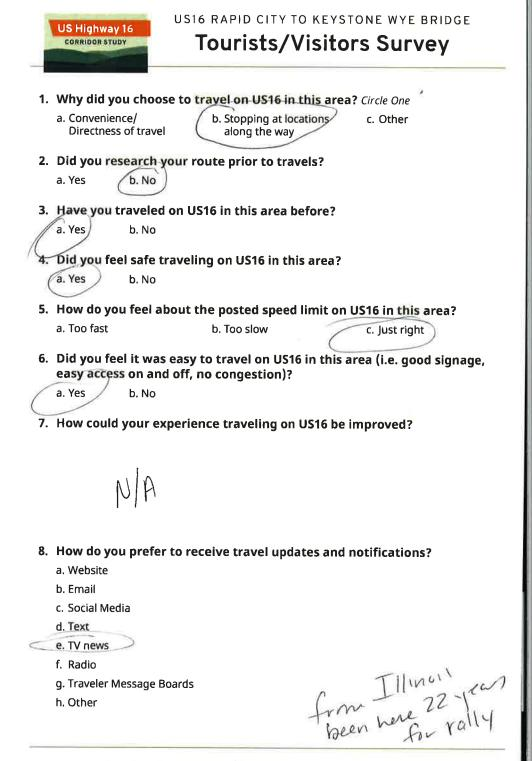
easy access on and off, no congestion)? a. Yes

7. How could your experience traveling on US16 be improved?

b. No

8. How do you prefer to receive travel updates and notifications?

- a. Website
- b. Email
- c. Social Media
- d. Text
- e. TV news
- f. Radio
- g.)Traveler Message Boards



g. Traveler Message Boards

# **Tourists/Visitors Survey**

1. Why did you choose to travel on US16 in this area? Circle One a. Convenience/ b. Stopping at locations c. Other Directness of travel along the way 2. Did you research your route prior to travels? a. Yes b. No 3. Have you traveled on US16 in this area before? a. Yes b. No 4. Did you feel safe traveling on US16 in this area? a. Yes b. No 5. How do you feel about the posted speed limit on US16 in this area? a. Too fast b. Too slow c. Just right 6. Did you feel it was easy to travel on US16 in this area (i.e. good signage, easy access on and off, no congestion)?



US Highway 16

CORRIDOR STUDY


b. No

7. How could your experience traveling on US16 be improved?

MA

#### 8. How do you prefer to receive travel updates and notifications?





## **Tourists/Visitors Survey**

- 1. Why did you choose to travel on US16 in this area? Circle One a. Convenience/ b. Stopping at locations c. Other Directness of travel along the way 2. Did you research your route prior to travels? /a. Yes b. No 3. Have you traveled on US16 in this area before? b. No a. Yes 4. Did you feel safe traveling on US16 in this area? a. Yes b. No 5. How do you feel about the posted speed limit on US16 in this area? a. Too fast b. Too slow c. Just right 6. Did you feel it was easy to travel on US16 in this area (i.e. good signage, easy access on and off, no congestion)? a. Yes b. No 7. How could your experience traveling on US16 be improved? Kaaks pretty good this
  - 8. How do you prefer to receive travel updates and notifications?
    - a. Website
    - b. Email
    - c. Social Media

US Highway 16

CORRIDOR STUDY

- d. Text
- e. TV news
- f. Radio
- g. Traveler Message Boards
- h. Other



**Tourists/Visitors Survey** 

- 1. Why did you choose to travel on US16 in this area? Circle One a. Convenience/ b. Stopping at locations c. Other Directness of travel along the way 2. Did you research your route prior to travels? a. Yes b. No 3. Have you traveled on US16 in this area before? a. Yes b. No 4. Did you feel safe traveling on US16 in this area? a. Yes b. No 5. How do you feel about the posted speed limit on US16 in this area? a. Too fast b. Too slow c. Just right 6. Did you feel it was easy to travel on US16 in this area (i.e. good signage, easy access on and off, no congestion)? a. Yes b. No
  - 7. How could your experience traveling on US16 be improved?

More by Silnzge to Scone

8. How do you prefer to receive travel updates and notifications?

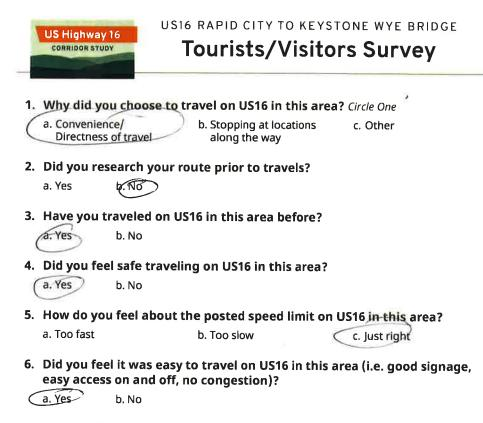
- a. Website
- b. Email
- c. Social Media

d. Text

- e. TV news
- f. Radio
- g. Traveler Message Boards

A. Other I clevit

Java-residents



7. How could your experience traveling on US16 be improved?



8. How do you prefer to receive travel updates and notifications?

- a. Website
- b. Email

c. Social Media

d. Text

e. TV news

f. Radio

g. Traveler Message Boards

### US16 RAPID CITY TO KEYSTONE WYE BRIDGE Tourists/Visitors Survey

#### 1. Why did you choose to travel on US16 in this area? Circle One

(a. convenience/ Directness of travel

US Highway 16

CORRIDOR STUDY

 b. Stopping at locations along the way

- 2. Did you research your route prior to travels? a. Yes (b. No)
- 3. Have you traveled on US16 in this area before?
- 4. Did you feel safe traveling on US16 in this area?

Did you feel safe tr a. Yes b. No

5. How do you feel about the posted speed limit on US16 in this area?

a. Too fast

b. Too slow

(c. Just right

c. Other

6. Did you feel it was easy to travel on US16 in this area (i.e. good signage, easy access on and off, no congestion)?



7. How could your experience traveling on US16 be improved?

- 8. How do you prefer to receive travel updates and notifications?
  - a. Website

b,Email

c. Social Media

d. Text


(e.)TV news

f, Radio g. Traveler Message Boards n. Other

from Siout

## **Tourists/Visitors Survey**

1. Why did you choose to travel on US16 in this area? Circle One



US Highway 16

CORRIDOR STUDY

b. Stopping at locations along the way

2. Did you research your route prior to travels?



b. No

b. No



4. Did you feel safe traveling on US16 in this area?



a. Yes

- 5. How do you feel about the posted speed limit on US16 in this area? a. Too fast

b. Too slow

Yust right

c. Other


6. Did you feel it was easy to travel on US16 in this area (i.e. good signage, easy access on and off, no congestion)?



7. How could your experience traveling on US16 be improved?



8. How do you prefer to receive travel updates and notifications?



#### US16 RAPID CITY TO KEYSTONE WYE BRIDGE US Highway 16 **Tourists/Visitors Survey** CORRIDOR STUDY 1. Why did you choose to travel on US16 in this area? Circle One a. Convenience/ b. Stopping at locations c. Other Directness of travel along the way 2. Did you research your route prior to travels? a. Yes b. No 3. Have you traveled on US16 in this area before? a. Yes b. No 4. Did you feel safe traveling on US16 in this area? a. Yes b. No 5. How do you feel about the posted speed limit on US16 in this area? a. Too fast b. Too slow c. Just right 6. Did you feel it was easy to travel on US16 in this area (i.e. good signage, easy access on and off, no congestion)?

7. How could your experience traveling on US16 be improved?

NONe

b. No

(a. Yes)

8. How do you prefer to receive travel updates and notifications?

a. Website

b. Email

c. Social Media

d. Text

e. TV news

f. Radio

g. Traveler Message Boards

h. Other

# **Tourists/Visitors Survey**

- 1. Why did you choose to travel on US16 in this area? Circle One
  - a. Convenience/ Directness of travel

**US Highway 16** 

CORRIDOR STUDY

b. Stopping at locations along the way



- 2. Did you research your route prior to travels?
- 3. Have you traveled on US16 in this area before?
- 4. Did you feel safe traveling on US16 in this area?
- 5. How do you feel about the posted speed limit on US16 in this area?

a. Too fast

b. Too slow

(c. Just right)

6. Did you feel it was easy to travel on US16 in this area (i.e. good signage, easy access on and off, no congestion)?

a. Yes

7. How could your experience traveling on US16 be improved?

b. No

it's been great, except during Sturgis vally

8. How do you prefer to receive travel updates and notifications?

a. Website

(b. Email

c. Social Media

d. Text

e. TV news

- f. Radio
- g. Traveler Message Boards
- h. Other



c. Other

# **Tourists/Visitors Survey**

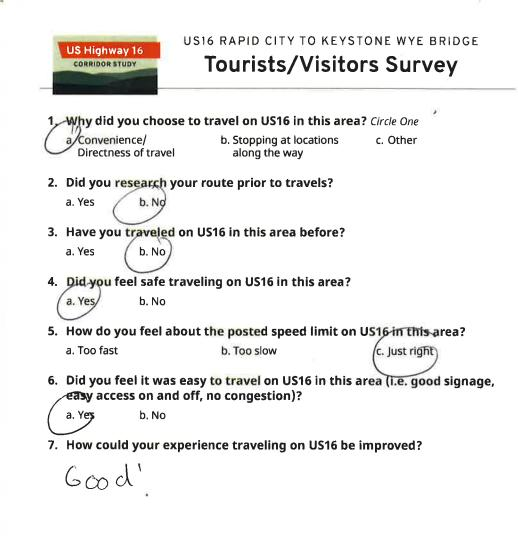
- 1. Why did you choose to travel on US16 in this area? Circle One
  - (a) Convenience/ Directness of travel
- b. Stopping at locations along the way
- 2. Did you research your route prior to travels? a. Yes
- 3. Have you traveled on US16 in this area before? a. Yes (b.)No
- 4. Did you feel safe traveling on US16 in this area?
- 5. How do you feel about the posted speed limit on US16 in this area? a. Too fast b. Too slow (c.) ust right
- 6. Did you feel it was easy to travel on US16 in this area (i.e. good signage, easy access on and off, no congestion)?
- a.Yes b. No
- 7. How could your experience traveling on US16 be improved?

- 8. How do you prefer to receive travel updates and notifications?
  - a. Website
  - b. Email
  - C Social Media
  - d. Text
  - e. TV news
  - f. Radio
  - g. Traveler Message Boards
  - h. Other

	US16 RAPID CITY TO KEYSTONE WYE BRIDGE			
	US Highway 16			
	Committee			
	1. Why did you choose to travel on US16 in this area? Circle One			
	a. Jonvenience/ Directness of travel b. Stopping at locations along the way			
	2. Did you research your route prior to travels?			
	eles b. No			
	3. Have you traveled on US16 in this area before?			
2	a. Yes b. No			
	4. Did you feel safe traveling on US16 in this area?			
	a. Yes b. No			
	5. How do you feel about the posted speed limit on US16 in this area?			
	a. Too fast b. Too slow C. Just right			
	6. Did you feel it was easy to travel on US16 in this area (i.e. good signage, easy access on and off, no congestion)?			
	Des b. No a little congested for trucks			
	7. How could your experience traveling on US16 be improved?			
	8. How do you prefer to receive travel updates and notifications?			
	Website			
	b. Email			
	Social Media			
	d. Text e. TV news			
	(f) Radio			
	g. Traveler Message Boards			
	h. Other			

Thank you for your input | Learn more at: www.us16corridor.com

0.0



- 8. How do you prefer to receive travel updates and notifications?
  - a. Website
  - b. Email
  - (c. Social Media
  - d. Text
  - e. TV news
  - f. Radio
  - g. Traveler Message Boards
  - h. Other



## **Tourists/Visitors Survey**

c. Other

- 1. Why did you choose to travel on US16 in this area? Circle One
  - a. Convenience/ Directness of travel
- b. Stopping at locations along the way
- 2. Did you research your route prior to travels? a. Yes b. No
- 3. Have you traveled on US16 in this area before? a. Yes b. No
- 4. Did you feel safe traveling on US16 in this area?
- 5. How do you feel about the posted speed limit on US16 in this area? a. Too fast b. Too slow c. Just right
- 6. Did you feel it was easy to travel on US16 in this area (i.e. good signage, easy access on and off, no congestion)?
   (a) Yes
   (b) No
- 7. How could your experience traveling on US16 be improved?

NONE SO FAIL. XU GNOLD

- 8. How do you prefer to receive travel updates and notifications?
  - a. Website
  - b. Email
  - c. Social Media
  - d. Text
  - e. TV news
  - f. Radio
  - g. Traveler Message Boards
  - h. Other



### **Tourists/Visitors Survey**

- 1. Why did you choose to travel on US16 in this area? Circle One
  - a. Convenience/ Directness of travel


along the way

b. stopping at locations c. Other

- 2. Did you research your route prior to travels? a. Yes b. No
- 3. Have you traveled on US16 in this area before? a. Yes b. No
- 4. Did you feel safe traveling on US16 in this area? (a. Yes b. No
- 5. How do you feel about the posted speed limit on US16 in this area? a. Too fast b. Too slow c. Just right
- 6. Did you feel it was easy to travel on US16 in this area (i.e. good signage, easy access on and off, no congestion)? (a. Yes b. No
- 7. How could your experience traveling on US16 be improved?

Traffic into RG Scemeda 1146 fast from South, so hod to take 2nd entrance.

- 8. How do you prefer to receive travel updates and notifications?
  - a. Website
  - b. Email
  - c. Social Media
  - d. Text
  - e. TV news
  - f. Radio
  - g. Traveler Message Boards
  - h. Other



### **Tourists/Visitors Survey**

c. Other

- 1. Why did you choose to travel on US16 in this area? Circle One
  - a. Convenience/ Directness of travel

b. Stopping at locations along the way

- 2. Did you research your route prior to travels? a. Yes (b. No)
- 3. Have you traveled on US16 in this area before? (a. Yes) b. No
- 4. Did-you feel safe traveling on US16 in this area? a. Yes b. No
- 5. How do you feel about the posted speed limit on US16 in this area? a. Too fast b. Too slow c. Just right
- Did you feel it was easy to travel on US16 in this area (i.e. good signage, easy access on and off, no congestion)?
   a. Yes
   b. No
- 7. How could your experience traveling on US16 be improved?



8. How do you prefer to receive travel updates and notifications?

- a. Website
- b. Email
- c. Social Media
- d. Text
- e. TV news
- f. Radio
- g. Traveler Message Boards

h. Other

NW Minnesotz



## **Tourists/Visitors Survey**

- 1. Why did you choose to travel on US16 in this area? Circle One
  - a. Convenience/ Directness of travel

b. Stopping at locations along the way

c. Öther

- 2. Did you research your route prior to travels?
- 3. Have you traveled on US16 in this area before?
- 4. Did you feel safe traveling on US16 in this area? a. Yes b. No
- 5. How do you feel about the posted speed limit on US16 in this area? a. Too fast b. Too slow c. Just right
- 6. Did you feel it was easy to travel on US16 in this area (i.e. good signage, easy access on and off, no congestion)?
   a. Yes
   b. No
- 7. How could your experience traveling on US16 be improved?

better Signage in some spots

8. How do you prefer to receive travel updates and notifications?

- a. Website
- b. Email
- c. Social Media
- d. Text
- e. TV news
- f. Radio
- g. Traveler Message Boards
- h. Other



## **Tourists/Visitors Survey**

- 1. Why did you choose to travel on US16 in this area? Circle One
  - a. Convenience/ Directness of travel
- b. Stopping at locations along the way
- c. Other
- 2. Did you research your route prior to travels? a. Ýes b. No
- 3. Have you traveled on US16 in this area before?

b. No a. Yes

b. No

- 4. Did you feel safe traveling on US16 in this area? a./Yes/ b. No
- 5. How do you feel about the posted speed limit on US16 in this area? a. Too fast b. Too slow c. Just right
- 6. Did you feel it was easy to travel on US16 in this area (i.e. good signage, easy access on and off, no congestion)? a. Yes
- 7. How could your experience traveling on US16 be improved?

- 8. How do you prefer to receive travel updates and notifications?
  - a. Website b. Email
  - c. Social Media
  - d. Text
  - e. TV news
  - f. Radio
  - g. Traveler Message Boards
  - h. Other

Michiki



### **Tourists/Visitors Survey**

- 1. Why did you choose to travel on US16 in this area? Circle One
  - a. Convenience/ Directness of travel
- b. Stopping at locations along the way
  - at locations c. Other way
- 2. Did you research your route prior to travels? a. Yes b. No
- 3. Have you traveled on US16 in this area before? (a. Yes b. No
- 4. Did you feel safe traveling on US16 in this area?
- 5. How do you feel about the posted speed limit on US16 in this area? a. Too fast b. Too slow c. Just right
- 6. Did you feel it was easy to travel on US16 in this area (i.e. good signage, easy access on and off, no congestion)?



b. No

7. How could your experience traveling on US16 be improved?

- 8. How do you prefer to receive travel updates and notifications?
  - a. Website b. Email
  - c. Social Media
  - d. Text
  - e. TV news
  - f. Radio
  - g. Traveler Message Boards
  - h. Other



## **Tourists/Visitors Survey**

c. Other

- 1. Why did you choose to travel on US16 in this area? Circle One '
  - a. Convenience/ Directness of travel
- b. stopping at locations along the way
- 2. Did you research your route prior to travels? a. Yes b. No
- 3. Have you traveled on US16 in this area before? a. Yes b. No
- 4. Did you feel safe traveling on US16 in this area?
- 5. How do you feel about the posted speed limit on US16 in this area? a. Too fast b. Too slow (c. Just right)
- 6. Did you feel it was easy to travel on US16 in this area (i.e. good signage, easy access on and off, no congestion)?
   a. Yes
   b. No
- 7. How could your experience traveling on US16 be improved?

NA

#### 8. How do you prefer to receive travel updates and notifications?

- a. Website
- 6. Email
- c. Social Media
- d. Text
- e. TV news
- f. Radio
- g. Traveler Message Boards
- h. Other

from TX



### **Tourists/Visitors Survey**

c. Other

- 1. Why did you choose to travel on US16 in this area? Circle One
  - a. Convenience/ Directness of travel

b. Stopping at locations along the way

- 2. Did you research your route prior to travels? a. Yes b. No
- 3. Have you traveled on US16 in this area before?

b. No

a. Yes

4. Did you feel safe traveling on US16 in this area?

- 5. How do you feel about the posted speed limit on US16 in this area? a. Too fast b. Too slow c) Just right
- 6. Did you feel it was easy to travel on US16 in this area (i.e. good signage, easy access on and off, no congestion)?

a. Yes b. No

7. How could your experience traveling on US16 be improved?

- potentially Improved smage

- 8. How do you prefer to receive travel updates and notifications?
  - a. Website
  - b. Email
  - c. Social Media
  - d. Text
  - e. TV news
  - ( f) Radio
  - g. Traveler Message Boards
  - h. Other



# **Tourists/Visitors Survey**

c. Other

- 1. Why did you choose to travel on US16 in this area? Circle One
  - a. Convenience/ Directness of travel

b. Stopping at locations along the way

- 2. Did you research your route prior to travels? a. Yes b. No
- 3. Have you traveled on US16 in this area before? . Yes b. No
- 4. Did you feel safe traveling on US16 in this area? . Yes b. No
- 5. How do you feel about the posted speed limit on US16 in this area? a. Too fast b. Too slow c. Just right
- 6. Did you feel it was easy to travel on US16 in this area (i.e. good signage, easy access on and off, no congestion)? b. No



7. How could your experience traveling on US16 be improved?

- 8. How do you prefer to receive travel updates and notifications?
  - (a. Website) b. Email
  - c. Social Media
  - d. Text
  - e. TV news
  - f. Radio
  - g. Traveler Message Boards
  - h. Other



### **Tourists/Visitors Survey**

- 1. Why did you choose to travel on US16 in this area? Circle One
  - a. Convenience/ Directness of travel

b. stopping at locations along the way

c. Other

- 2. Did you research your route prior to travels? a. Yes b. No
- 3. Have you traveled on US16 in this area before? a. Yes
- 4. Did you feel safe traveling on US16 in this area?
- 5. How do you feel about the posted speed limit on US16 in this area? a. Too fast b. Too slow c. Just right
- 6. Did you feel it was easy to travel on US16 in this area (i.e. good signage, easy access on and off, no congestion)?

A. Yes b. No

7. How could your experience traveling on US16 be improved?

More gas statims/convenience stores

8. How do you prefer to receive travel updates and notifications?

b. Email

- c. Social Media
- d. Text
- e. TV news
- f. Radio
- g. Traveler Message Boards
- h. Other



### **Tourists/Visitors Survey**

- 1. Why did you choose to travel on US16 in this area? Circle One
  - a. Convenience/ Directness of travel

b. stopping at locations along the way

c. Other

- 2. Did you research your route prior to travels?
- 3. Have you traveled on US16 in this area before? a. Yes (b. No)
- 4. Did you feel safe traveling on US16 in this area? a. Yes b. No
- 5. How do you feel about the posted speed limit on US16 in this area? a. Too fast b. Too slow c. Just right
- 6. Did you feel it was easy to travel on US16 in this area (i.e. good signage, easy access on and off, no congestion)?
   a. Yes
   b. No
- 7. How could your experience traveling on US16 be improved?



- 8. How do you prefer to receive travel updates and notifications?
  - a. Website)
  - b. Email
  - c. Social Media
  - d. Text
  - e. TV news
  - f. Radio
  - g. Traveler Message Boards
  - h. Other



### **Tourists/Visitors Survey**

- 1. Why did you choose to travel on US16 in this area? Circle One
  - a. Convenience/ Directness of travel

b. Stopping at locations along the way

c. Other

Juserne

- 2. Did you research your route prior to travels?
- 3. Have you traveled on US16 in this area before?
- 4. Did you feel safe traveling on US16 in this area?
- 5. How do you feel about the posted speed limit on US16 in this area? a. Too fast b. Too slow
- 6. Did you feel it was easy to travel on US16 in this area (i.e. good signage, easy access on and off, no congestion)? (a. Yes) b. No
- 7. How could your experience traveling on US16 be improved?

8. How do you prefer to receive travel updates and notifications?

- (a. Website
- b. Email
- c. Social Media
- d. Text
- e. TV news
- f. Radio
- g. Traveler Message Boards
- h. Other



# **Tourists/Visitors Survey**

- 1. Why did you choose to travel on US16 in this area? Circle One
  - a. Convenience/ Directness of travel

b. Stopping at locations along the way c. Other

- 2. Did you research your route prior to travels? a. Yes (b. No been here before
- 3. Have-you traveled on US16 in this area before?
- 4. Did you feel safe traveling on US16 in this area?
- 5. How do you feel about the posted speed limit on US16 in this area? a. Too fast b. Too slow c. Just right
- 6. Did you feel it was easy to travel on US16 in this area (i.e. good signage, easy access on and off, no congestion)? a. Yes b. No
- 7. How could your experience traveling on US16 be improved?

8. How do you prefer to receive travel updates and notifications?

- a. Website
- b. Email
- c. Social Media
- d. Text
- e. TV news
- f. Radio
- g. Traveler Message Boards
- h. Other



### **Tourists/Visitors Survey**

1. Why did you choose to travel on US16 in this area? Circle One

1hh

a. Convenience/ Directness of travel

a. Yes

b. Stopping at locations along the way

re

c. Other

2. Did you research your route prior to travels?

b. No

3. Have you traveled on US16 in this area before? a. Yes b. No

- 4. Did you feel safe traveling on US16 in this area?
- 5. How do you feel about the posted speed limit on US16 in this area? a. Too fast b. Too slow (c. Just right)
- Did you feel it was easy to travel on US16 in this area (i.e. good signage, easy access on and off, no congestion)?
   a. Yes
   b. No
- 7. How could your experience traveling on US16 be improved?

N/A

8. How do you prefer to receive travel updates and notifications?

- a. Website
- b. Email
- c. Social Media
- d. Text

e. TV news

f. Radio

- g. Traveler Message Boards
- h. Other

NYMIN



### **Tourists/Visitors Survey**

1. Why did you choose to travel on US16 in this area? Circle One

a. Convenience/ Directness of travel b. Stopping at locations along the way

- c. Other
- 2. Did you research your route prior to travels? a. Yes (b. No) No livehere
- 3. Have you traveled on US16 in this area before? (a. Yes) b. No
- 4. Did you feel safe traveling on US16 in this area?
- 5. How do you feel about the posted speed limit on US16 in this area? a. Too fast b. Too slow Just right
- 6. Did you feel it was easy to travel on US16 in this area (i.e. good signage, easy access on and off, no congestion)? (a. Yes) b. No
- 7. How could your experience traveling on US16 be improved?

maybe a light of Nect Yoke.

- 8. How do you prefer to receive travel updates and notifications?
  - a. Website
  - b. Email
  - c. Social Media
  - d. Text

e. TV news

- (f. Radio)
- g. Traveler Message Boards

h. Other

resident



### **Tourists/Visitors Survey**

1. Why did you choose to travel on US16 in this area? Circle One

a. Convenience/ Directness of travel b. Stopping at locations along the way

- c. Other
- 2. Did you research your route prior to travels?
- 3. Have you traveled on US16 in this area before?



a. Yes

b. No

b. No

- 4. Did you feel safe traveling on US16 in this area?
- 5. How do you feel about the posted speed limit on US16 in this area? a. Too fast b. Too slow C. Just right
- 6. Did you feel it was easy to travel on US16 in this area (i.e. good signage, easy access on and off, no congestion)?



b. No

7. How could your experience traveling on US16 be improved?

it's difficult to get out of locations (Replife Gardens, Bear the highway (oun

- 8. How do you prefer to receive travel updates and notifications?
  - a. Website
  - b. Email
  - c. Social Media

d. Pext

- e. TV news
- f. Radio
- g. Traveler Message Boards
- h. Other

cal



### **Tourists/Visitors Survey**

- 1. Why did you choose to travel on US16 in this area? Circle One
  - a. Convenience/ Directness of travel

b. Stopping at locations along the way

c. Other

- 2. Did you research your route prior to travels? b. No a. Yes
- 3. Have you traveled on US16 in this area before? b. No a. Yes

#### 4. Did you feel safe traveling on US16 in this area? A. Yes b. No

- 5. How do you feel about the posted speed limit on US16 in this area? a. Too fast b. Too slow Just right
- 6. Did you feel it was easy to travel on US16 in this area (i.e. good signage, easy access on and off, no congestion)?



b. No

7. How could your experience traveling on US16 be improved?

lower speed limit by the tourist destinations such as bear count Reptile Gardens, etc

#### 8. How do you prefer to receive travel updates and notifications?

- a. Website
- b. Email
- c. Social Media
- d. Text
- e. TV news
- (f)Radio
  - g. Traveler Message Boards
- h. Other



### **Tourists/Visitors Survey**

1. Why did you choose to travel on US16 in this area? Circle One

a. Convenience/ irectness of travel b. Stopping at locations along the way

- c. Other
- 2. Did you research your route prior to travels?
- 3. Have you traveled on US16 in this area before?
- 4. Did you feel safe traveling on US16 in this area?
  - a. Yes
- 5. How do you feel about the posted speed limit on US16 in this area? (a. Too fast b. Too slow c. Just right
- 6. Did you feel it was easy to travel on US16 in this area (i.e. good signage, easy access on and off, no congestion)?

a. Yes b. No

7. How could your experience traveling on US16 be improved?

- speed limit is too high for the curves - need more warnings for curves

- 8. How do you prefer to receive travel updates and notifications?
  - a. Website
  - b. Email
  - c. Social Media
  - d. Text
  - e. TV news
  - f. Radio
  - g. Traveler Message Boards

(h)Other Google Maps



## **Tourists/Visitors Survey**

- 1. Why did you choose to travel on US16 in this area? Circle One
  - a. Convenience/ Directness of travel

b. Suppping at locations

ations c. Other

- 2. Did you research your route prior to travels? a. Yes b. No
- 3. Have you traveled on US16 in this area before? a. Yes (b. No)
- 4. Did you feel safe traveling on US16 in this area?
- 5. How do you feel about the posted speed limit on US16 in this area? a. Too fast b. Too slow (c. Just right)
- 6. Did you feel it was easy to travel on US16 in this area (i.e. good signage, easy access on and off, no congestion)?



b. No

7. How could your experience traveling on US16 be improved?

8. How do you prefer to receive travel updates and notifications?

### a. Website

- b. Imail
- c. Social Media
- d. Text
- e. TV news
- f. Radio
- g. Traveler Message Boards
- h. Other



### **Tourists/Visitors Survey**

- 1. Why did you choose to travel on US16 in this area? Circle One
  - a. Convenience/ Directness of travel
- b. Stopping at locations

c. Other

- 2. Did you research your route prior to travels?
- 3. Have you traveled on US16 in this area before?
- 4. Did you feel safe traveling on US16 in this area?
- 5. How do you feel about the posted speed limit on US16 in this area? a. Too fast b. Too slow c. Just right
- 6. Did you feel it was easy to travel on US16 in this area (i.e. good signage, easy access on and off, no congestion)?



7. How could your experience traveling on US16 be improved?

- 8. How do you prefer to receive travel updates and notifications?
  - a. Website
  - b. Email
  - c. Social Media
  - d. Text
  - e. TV news
  - f. Radio
  - g. Traveler Message Boards

h)Other



## **Tourists/Visitors Survey**

- 1. Why did you choose to travel on US16 in this area? Circle One
  - a. Convenience/ Directness of travel

b. Stopping at locations along the way

- ns c. Other
- 2. Did you research your route prior to travels?
- 3. Have you traveled on US16 in this area before? (a. Yes, b. No
- 4. Did you feel safe traveling on US16 in this area?
- 5. How do you feel about the posted speed limit on US16 in this area? a. Too fast b. Too slow c. just right
- 6. Did you feel it was easy to travel on US16 in this area (i.e. good signage, easy access on and off, no congestion)?



b. No

7. How could your experience traveling on US16 be improved?


8. How do you prefer to receive travel updates and notifications?

a. Website b. Email c. Social Media d. Text e. TV news f. Radio g. Traveler Message Boards h) Other 6000 e m



## **Tourists/Visitors Survey**

1. Why did you choose to travel on US16 in this area? Circle One



b. Stopping at locations along the way

- c. Other
- 2. Did you research your route prior to travels? . Yes b. No
- 3. Have you traveled on US16 in this area before? a. Yes b. No

4. Did you feel safe traveling on US16 in this area?

a. Yes

- b. No
- 5. How do you feel about the posted speed limit on US16 in this area?
  - . Just right,
- 6. Did you feel it was easy to travel on US16 in this area (i.e. good signage, easy access on and off, no congestion)?

a. Yes

a. Too fast

b. No

7. How could your experience traveling on US16 be improved? need electric vehicle chargin

b. Too slow

- 8. How do you prefer to receive travel updates and notifications?
  - a. Website
  - b. Email
  - c. Social Media
  - d. Text
  - e. TV news
  - f. Radio
  - g. Traveler Message Boards

Google Maps h. Other



### **Tourists/Visitors Survey**

- 1. Why did you choose to travel on US16 in this area? Circle One
  - a. Convenience/ Directness of travel

b. Stopping at locations along the way

c. Other

- 2. Did you research your route prior to travels? a. Yes (b. No)
- 3. Have you traveled on US16 in this area before?


b. No

- 4. Did you feel safe traveling on US16 in this area?
- 5. How do you feel about the posted speed limit on US16 in this area?

a. Too fast	b. Too slow	c. Just right
Too Fast	for the townist	season, just right normally

- 6. Did you feel it was easy to travel on US16 in this area (i.e. good signage, easy access on and off, no congestion)?
  - a. Yes b. No too much congestion on/off during tourist season
- 7. How could your experience traveling on US16 be improved?

- 8. How do you prefer to receive travel updates and notifications?
  - a.Website
  - b. Email
  - c. Social Media
  - d. Text
  - e. V news
  - f. Radio
  - g. Traveler Message Boards
  - h. Other



# **Tourists/Visitors Survey**

- 1. Why did you choose to travel on US16 in this area? Circle One
  - a. Convenience/ Directness of travel
- along the way
- b. Stopping at locations c. Other
- 2. Did you research your route prior to travels? a. Yes b. No
- 3. Have you traveled on US16 in this area before?
- a. Yes

b. No

- 4. Did you feel safe traveling on US16 in this area? Yes b. No
- 5. How do you feel about the posted speed limit on US16 in this area? a. Too fast b. Too slow (c. Just right
- 6. Did you feel it was easy to travel on US16 in this area (i.e. good signage, easy access on and off, no congestion)?



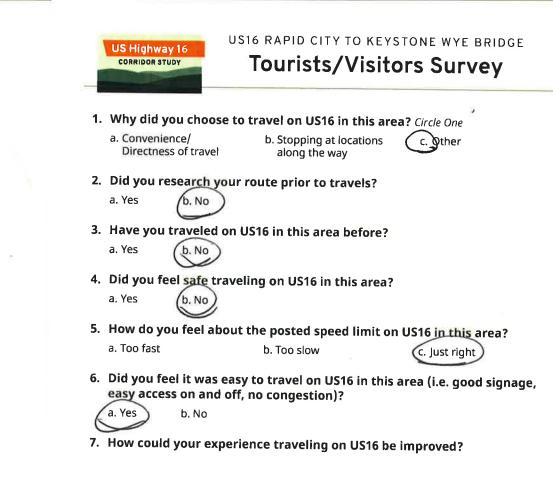
b. No

7. How could your experience traveling on US16 be improved?

8. How do you prefer to receive travel updates and notifications?

- a. Website b. Email
- c. Social Media
- d. Text
- e. TV news
- f. Radio
- g. Traveler Message Boards

Dother Google Map>



- 8. How do you prefer to receive travel updates and notifications?
  - a. Website
  - b. Email
  - c. Social Media
  - d. Text
  - e. TV news
  - f. Radio
  - g. Traveler Message Boards

(h)Other Google



## **Tourists/Visitors Survey**

- 1. Why did you choose to travel on US16 in this area? Circle One
  - a. Convenience/ **Directness of travel**

b. Stopping at locations solong the way

c. Other

- 2. Did you research your route prior to travels? a. Yes b. No
- 3. Have you traveled on US16 in this area before? a. Yes b. No
- 4. Did you feel safe traveling on US16 in this area?



b. No

- 5. How do you feel about the posted speed limit on US16 in this area? a. Too fast b. Too slow (c. Just right
- 6. Did you feel it was easy to travel on US16 in this area (i.e. good signage, easy access on and off, no congestion)?



b. No

7. How could your experience traveling on US16 be improved?

8. How do you prefer to receive travel updates and notifications?

- a. Website
- b. Email
- c. Social Media

h. other 511

- d. Text
- e. TV news
- f. Radio
- g. Traveler Message Boards



## **Tourists/Visitors Survey**

- 1. Why did you choose to travel on US16 in this area? Circle One
  - a. Convenience/ Directness of travel

b. Stopping at locations along the way

c. Other

- 2. Did you research your route prior to travels?
- a. Yes

b. No

- 3. Have you traveled on US16 in this area before?
- a. Yes

a. Yes

4. Did you feel safe traveling on US16 in this area? b. No

b. No

- 5. How do you feel about the posted speed limit on US16 in this area? a. Too fast b. Too slow c. Just right
- 6. Did you feel it was easy to travel on US16 in this area (i.e. good signage, easy access on and off, no congestion)?



7. How could your experience traveling on US16 be improved?

- 8. How do you prefer to receive travel updates and notifications?
  - a. Website
  - b. Email
  - c. Social Media
  - d. Text
  - e. TV news
  - f. Radio
  - (g.) raveler Message Boards
  - h. Other



## **Tourists/Visitors Survey**

c. Other

1. Why did you choose to travel on US16 in this area? Circle One

a Convenience/ Directness of travel b. Stopping at locations along the way

- 2. Did you research your route prior to travels?
- 3. Have you traveled on US16 in this area before? a. Yes
- **4. Did you feel safe traveling on US16 in this area?**
- 5. How do you feel about the posted speed limit on US16 in this area? a. Too fast b. Too slow
- 6. Did you feel it was easy to travel on US16 in this area (i.e. good signage, easy access on and off, no congestion)?
   (a) Yes b. No
- 7. How could your experience traveling on US16 be improved?

8. How do you prefer to receive travel updates and notifications?

- A. Website
- b. Email c. Social Media
- d. Text
- e. TV news
- f. Radio
- g. Traveler Message Boards
- h. Other



## **Tourists/Visitors Survey**

1. Why did you choose to travel on US16 in this area? Circle One a. Convenience/ b. Stopping at locations c. Other Directness of travel along the way 2. Did you research your route prior to travels? a. Yes b. No 3. Have you traveled on US16 in this area before? a. Yes b. No 4. Did you feel safe traveling on US16 in this area? a. Yes b. No 5. How do you feel about the posted speed limit on US16 in this area? a. Too fast b. Too slow c. Just right 6. Did you feel it was easy to travel on US16 in this area (i.e. good signage, easy access on and off, no congestion)? Yes b. No 7. How could your experience traveling on US16 be improved? - fi signage onto 16 from I90 could be more obvious - signage in general 8. How do you prefer to receive travel updates and notifications? a. Website b. Email c. Social Media d. Text e. TV news f. Radio Traveler Message Boards q. Google maps h. Other 7 bikers Collabor is one



## **Tourists/Visitors Survey**

- 1. Why did you choose to travel on US16 in this area? Circle One
  - a. Convenience/ Directness of travel
- b. Stopping at locations

at locations c. Other way

- 2. Did you research your route prior to travels? (a. Yes) b. No
- 3. Have you traveled on US16 in this area before? a. Yes b. No
- 4. Did you feel safe traveling on US16 in this area? a. Yes b. No
- 5. How do you feel about the posted speed limit on US16 in this area? a. Too fast b. Too slow c. Just right
- 6. Did you feel it was easy to travel on US16 in this area (i.e. good signage, easy access on and off, no congestion)?



7. How could your experience traveling on US16 be improved?

8. How do you prefer to receive travel updates and notifications?

- a. Vebsite b. Email
- c. Social Media
- d. Text
- e. TV news
- f. Radio
- g. Traveler Message Boards
- h. Other



## **Tourists/Visitors Survey**

c. Other

- 1. Why did you choose to travel on US16 in this area? Circle One
  - a. Convenience/ Directness of travel

b. Stopping at locations along the way

- 2. Did you research your route prior to travels? (a. Yes) b. No
- 3. Have you traveled on US16 in this area before? a. Yes (b. No)
- 4. Did you feel safe traveling on US16 in this area?

b. No

b. No

- a. Yes
- 5. How do you feel about the posted speed limit on US16 in this area? a. Too fast b. Too slow c. Just right
- 6. Did you feel it was easy to travel on US16 in this area (i.e. good signage, easy access on and off, no congestion)?



7. How could your experience traveling on US16 be improved?

- 8. How do you prefer to receive travel updates and notifications?
  - a. Website
  - b. Email
  - c. Social Media
  - d. Text
  - e. TV news
  - f. Radio
  - g. Traveler Message Boards
  - h. Other



## **Tourists/Visitors Survey**

1. Why did you choose to travel on US16 in this area? Circle One a. convenience/ b. Stopping at locations c. Other Directness of travel along the way 2. Did you research your route prior to travels? a. Yes b. No, 3. Have you traveled on US16 in this area before? a. Yes b. No 4. Did you feel safe traveling on US16 in this area? a. Yes b. No 5. How do you feel about the posted speed limit on US16 in this area? a. Too fast b. Too slow (c. Just right) 6. Did you feel it was easy to travel on US16 in this area (i.e. good signage, easy access on and off, no congestion)? a/Yes b. No 7. How could your experience traveling on US16 be improved? N/A 8. How do you prefer to receive travel updates and notifications? a. Website b Email c. Social Media from Juscany, Italy d. Text e. TV news f. Radio g. Traveler Message Boards

h. Other

# **Tourists/Visitors Survey**

1. Why did you choose to travel on US16 in this area? Circle One a. Convenience/ b. Stopping at locations c. Other Directness of travel along the way 2. Did you research your route prior to travels? a. Yes b. No 3. Have you traveled on US16 in this area before? (a. Yes b. No 4. Did you feel safe traveling on US16 in this area? a. Yes b. No 5. How do you feel about the posted speed limit on US16 in this area? a. Too fast b. Too slow c. Just right 6. Did you feel it was easy to travel on US16 in this area (i.e. good signage, easy access on and off, no congestion)? a. Yes b. No 7. How could your experience traveling on US16 be improved?

# NA

8. How do you prefer to receive travel updates and notifications?

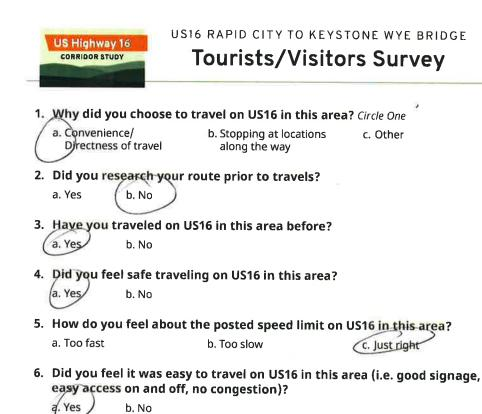
- a. Website
- b. Email
- c. Social Media

US Highway 16

CORRIDOR STUDY

- d. Text
- e. TV news
- f. Radio
- g. Traveler Message Boards

h. Other



7. How could your experience traveling on US16 be improved?

8. How do you prefer to receive travel updates and notifications?

- a. Website b-Email c. Social Media d. Text
- e. TV news
- f. Radio
- (g. Traveler Message Boards
- h. Other



## **Tourists/Visitors Survey**

c. Other

- 1. Why did you choose to travel on US16 in this area? Circle One
  - J. Convenience/ Directness of travel
- b. Stopping at locations along the way
- 2. Did you research your route prior to travels? a. Yes (b. No)
- 3. Have you traveled on US16 in this area before? a. Yes b. No
- 4. Did you feel safe traveling on US16 in this area? a. Yes b. No
- 5. How do you feel about the posted speed limit on US16 in this area? a. Too fast b. Too slow c. Just right
- 6. Did you feel it was easy to travel on US16 in this area (i.e. good signage, easy access on and off, no congestion)?

a. Yes b. No

7. How could your experience traveling on US16 be improved?

#### 8. How do you prefer to receive travel updates and notifications?

- a. Website
- b. Email
- c. Social Media
- d. Text
- e. TV news
- (f.)Radio
- g. Traveler Message Boards
- h. Other



## **Tourists/Visitors Survey**

- 1. Why did you choose to travel on US16 in this area? Circle One
  - a. Convenience/ Directness of travel

b. stopping at locations along the way


locations c. Other

- 2. Did you research your route prior to travels?
- 3. Have you traveled on US16 in this area before? a. Yes b. No
- 4. Did you feel safe traveling on US16 in this area? a. Yes b. No
- 5. How do you feel about the posted speed limit on US16 in this area? a. Too fast b. Too slow c. Just right
- 6. Did you feel it was easy to travel on US16 in this area (i.e. good signage, easy access on and off, no congestion)?
   (a. Yes) b. No
- 7. How could your experience traveling on US16 be improved?



#### 8. How do you prefer to receive travel updates and notifications?

- a. Website
- b. Email
- c. Social Media
- d. Text
- e. TV news
- f. Radio
- g. Traveler Message Boards
- h. Other



## **Tourists/Visitors Survey**

1. Why did you choose to travel on US16 in this area? Circle One a. donvenience/ b. Stopping at locations c. Other birectness of travel along the way 2. Did you research your route prior to travels? a. Yes b. No 3. Have you traveled on US16 in this area before? a. Yes b. No 4. Did you feel safe traveling on US16 in this area? a. Yes b. No 5. How do you feel about the posted speed limit on US16 in this area? a. Too fast b. Too slow (c. Just right 6. Did you feel it was easy to travel on US16 in this area (i.e. good signage, easy access on and off, no congestion)? a. Yes b. No 7. How could your experience traveling on US16 be improved?

How do you prefer to receive travel updates and notifications?
a. Website
b. Email
c. Social Media
d. Text
e. TV news
f. Radio
9. Traveler Message Boards
h. Other



## **Tourists/Visitors Survey**

- 1. Why did you choose to travel on US16 in this area? Circle One (a. convenience/ c. Other
  - **Directness of travel**

b. Stopping at locations along the way

- 2. Did you research your route prior to travels? Yes b. No
- 3. Have you traveled on US16 in this area before? a. Yes b. No
- 4. Did you feel safe traveling on US16 in this area? a. Yes b. No
- 5. How do you feel about the posted speed limit on US16 in this area? a. Too fast b. Too slow c. Just right
- 6. Did you feel it was easy to travel on US16 in this area (i.e. good signage, easy access on and off, no congestion)?

a. Yes

7. How could your experience traveling on US16 be improved?

higher speed limit

b. No

- 8. How do you prefer to receive travel updates and notifications?
  - a. Website
  - b. Email
  - c. Social Media
  - d. Text
  - e. TV news
  - f. Radio
  - g. Traveler Message Boards

(DOther Google Mags



## **Tourists/Visitors Survey**

1. Why did you choose to travel on US16 in this area? Circle One

a. convenience/ birectness of travel b. Stopping at locations c. Other along the way

- 2. Did you research your route prior to travels?
- 3. Have you traveled on US16 in this area before?

a. Yes 6. No

- 4. Did you feel safe traveling on US16 in this area? a. Yes b. No
- 5. How do you feel about the posted speed limit on US16 in this area? a. Too fast b. Too slow (c. Just right
- 6. Did you feel it was easy to travel on US16 in this area (i.e. good signage, easy access on and off, no congestion)?
- a. Yes (b. No -> It's weird that the exits to the left sometimes - better signage to warn about exits - too many stoplights by Rapid City - the exits by Rockerville are confusion
- 8. How do you prefer to receive travel updates and notifications?
  - a. Website
  - b. Email
  - c. Social Media
  - d. Text
  - e. TV news
  - f. Radio
  - g. Traveler Message Boards

(h)Other Google Maps



## Tourists/Visitors Survey

1. Why did you choose to travel on US16 in this area? Circle One

a. Convenience/ Directness of travel b. Stopping at locations along the way

- ions c. Other
- 2. Did you research your route prior to travels?
- 3. Have you traveled on US16 in this area before?
- 4. Did you feel safe traveling on US16 in this area?
- 5. How do you feel about the posted speed limit on US16 in this area? a. Too fast b. Too slow c. Just right
- 6. Did you feel it was easy to travel on US16 in this area (i.e. good signage, easy access on and off, no congestion)?

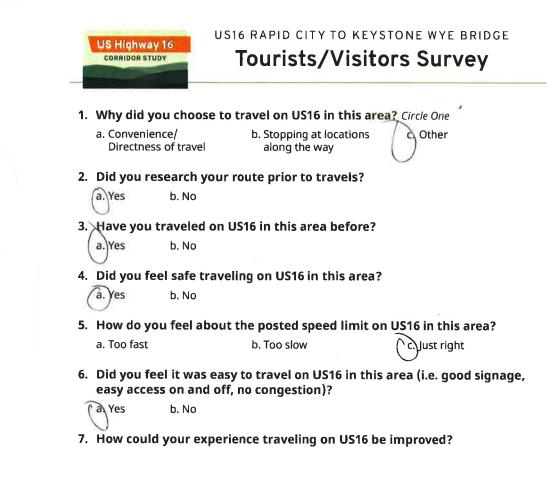


b. No

- 7. How could your experience traveling on US16 be improved? re-surface the road
- 8. How do you prefer to receive travel updates and notifications?
  - a. Website
  - b. Email
  - c. Social Media
  - d. Text
  - e. TV news
  - f. Radio

g. Traveler Message Boards

h. Other GPS/google maps



8. How do you prefer to receive travel updates and notifications?

- a. Website
- b. Email
- c. Social Media
- d. Text
- e. TV news
- f. Radio
- g. Traveler Message Boards
- h.Other



## **Tourists/Visitors Survey**

1. Why did you choose to travel on US16 in this area? Circle One a. Gonvenience/ b. Stopping at locations c. Other Directness of travel along the way 2. Did you research your route prior to travels? a. Yes b. No 3. Have you traveled on US16 in this area before? a. Yes b. No 4. Did you feel safe traveling on US16 in this area? a. Yes b. No 5. How do you feel about the posted speed limit on US16 in this area? a. Too fast b. Too slow c. Just right 6. Did you feel it was easy to travel on US16 in this area (i.e. good signage, easy access on and off, no congestion)? a. Yes b. No 7. How could your experience traveling on US16 be improved?

8. How do you prefer to receive travel updates and notifications?

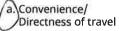
- a. Website b. Email
- c. Social Media
- d. Text
- e. TV news
- f. Radio
- g. Traveler Message Boards
- h. Other



# **Tourists/Visitors Survey**

c. Other

1. Why did you choose to travel on US16 in this area? Circle One



b. Stopping at locations along the way

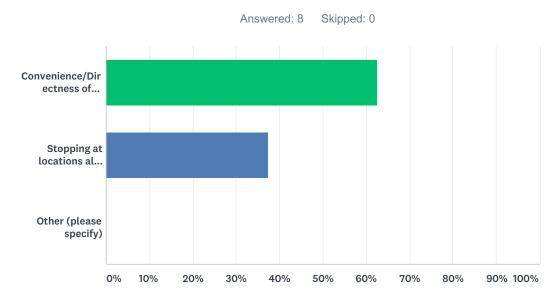
- 2. Did you research your route prior to travels? a. Yes b. No
- 3. Have you traveled on US16 in this area before? a. Yes b. No
- 4. Did you feel safe traveling on US16 in this area? a. Yes b. No
- 5. How do you feel about the posted speed limit on US16 in this area? a. Too fast b. Too slow c. Just right
- 6. Did you feel it was easy to travel on US16 in this area (i.e. good signage, easy access on and off, no congestion)?
   a. Yes
   b. No
- 7. How could your experience traveling on US16 be improved?

- 8. How do you prefer to receive travel updates and notifications?
  - a. Website
  - b. Email
  - c. Social Media

d. Text

- (é. T) news
- f. Radio
- g. Traveler Message Boards
- h. Other

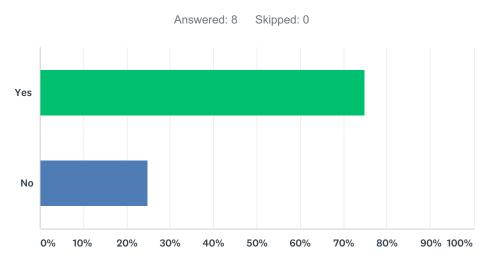
# Q1 Why did you choose to travel on US16 in this area?



ANSWER CHOICES		RESPONSES	
Convenience/Directness of travel		62.50%	5
Stopping at locations along the way		37.50%	3
Other (please specify)		0.00%	0
TOTAL			8
#	OTHER (PLEASE SPECIFY)	DATE	

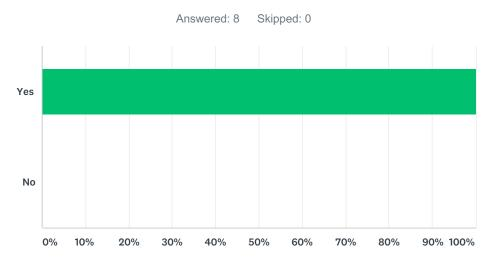
There are no responses.

# Q2 Did you research your route prior to travels?



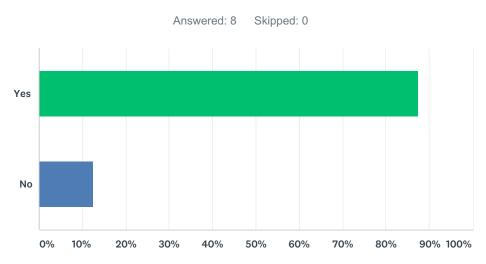
ANSWER CHOICES	RESPONSES	
Yes	75.00%	6
No	25.00%	2
TOTAL		8

# Q3 Have you traveled on US16 in this area before?



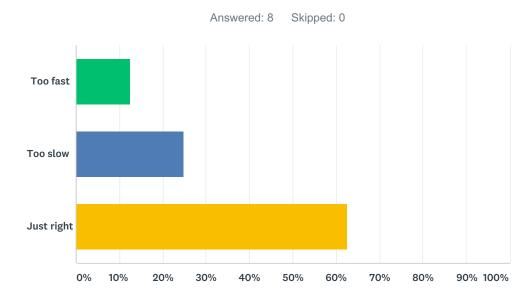
ANSWER CHOICES	RESPONSES	
Yes	100.00%	8
No	0.00%	0
TOTAL		8

# Q4 Did you feel safe traveling on US16 in this area?



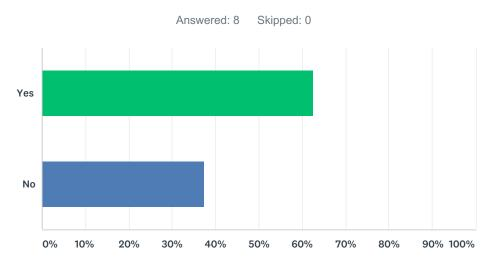
ANSWER CHOICES	RESPONSES	
Yes	87.50%	7
No	12.50%	1
TOTAL		8

# Q5 How do you feel about the posted speed limit on US16 in this area?



ANSWER CHOICES	RESPONSES	
Too fast	12.50%	1
Too slow	25.00%	2
Just right	62.50%	5
TOTAL		8

# Q6 Did you feel it was easy to travel on US16 in this area (i.e. good signage, easy access on and off, no congestion)?



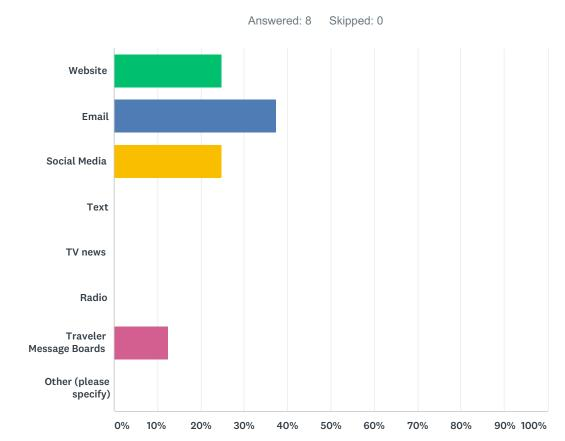
ANSWER CHOICES	RESPONSES	
Yes	62.50%	5
No	37.50%	3
TOTAL		8

# Q7 How could your experience traveling on US16 in this area be improved?

Answered: 5 Skipped: 3

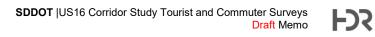
#	RESPONSES	DATE
1	Congestion especially near Rockerville and Catron intersection.	9/18/2019 10:24 AM
2	More acceleration lanes on steep inclines, more turn lanes and longer turn lanes for decelleration	9/10/2019 7:21 PM
3	Easier to pull on or off	8/8/2019 12:52 PM
4	More lights test.	8/8/2019 11:15 AM
5	Add turn lanes	7/31/2019 11:53 AM

# Q8 How do you prefer to receive travel updates and notifications?



ANSWER CHOICES	RESPONSES	
Website	25.00%	2
Email	37.50%	3
Social Media	25.00%	2
Text	0.00%	0
TV news	0.00%	0
Radio	0.00%	0
Traveler Message Boards	12.50%	1
Other (please specify)	0.00%	0
TOTAL		8

#	OTHER (PLEASE SPECIFY)	DATE
	There are no responses.	



Section 2

Commuter Surveys

RAPID CITY-AREA US Highway 16 CORRIDOR STUDY **Resident/Commuter Survey** 1. Why do you choose US16 for your commute? Circle One a. Convenience/ b. Stopping at locations c. Other Directness of travel along the way 2. Do you feel safe driving US16 in this area? a. Yes b. No 3. Are there specific locations where you don't feel safe? Calvary Baptist intersections of Wheran weas at School also Reptile Gardens + bloar 4 How do you feel about the posted speed limit on US16 in this area? a. Too fast b. Too slow c. lust right 5. Do you feel it is easy to commute on US16 (e.g. good signage, easy access on and off, no congestion)? a. Yes No 6. How could your experience commuting on US16 be improved? More traffic lights turn lanes Rumble strips @ intersections 7. Circle the top 3 improvements that would enhance your user experience on a daily basis. a. Digital Messaging (i.e. weather/road d. Additional Turn Lanes condition warnings) e. Roadway Lighting b. Variable Speed Limits based upon f. Additional Traffic Signals real-time weather/traffic conditions g. Controlled/Improved Access e. Intersection Safety Improvements (i.e. Neck Yoke Road/Catron Blvd.) h. Other 8. How do you prefer to receive travel updates and notifications? a. Website e. TV news b. Email f. Radio c. Social Media g. Traveler Message Boards d. Text h. Other

A more papety at school intersection-- flashing lights -romble strips - "school / church" drive way Signs as used in other states - plower speed limits - FOG warning lights/signs & I have seen so many accidents in the morning-I wormy a child will be killed before any road safety improvements are made

ZIM 9/24/19



## RAPID CITY-AREA **Resident/Commuter Survey**

c. Other

- 1. Why do you choose US16 for your commute? Circle One
  - (a) Convenience/ Directness of travel

b. Stopping at locations along the way

2. Do you feel safe driving US16 in this area?

/a)Yes

b. No

3. Are there specific locations where you don't feel safe?

Crossing over into Zion et certain times of the day

- 4. How do you feel about the posted speed limit on US16 in this area? c. Just right a. Joo fast b. Too slow
- 5. Do you feel it is easy to commute on US16 (e.g. good signage, easy access on and off, no congestion)? (a)Yes b. No
- 6. How could your experience commuting on<sub>1</sub>US16 be improved? Slower - or more 11049
- 7. Circle the top 3 improvements that would enhance your user experience on a daily basis.
  - a. Digital Messaging (i.e. weather/road condition warnings)
  - b. Variable Speed Limits based upon real-time weather/traffic conditions
- e Roadway Lighting f. Additional Traffic Signals g,)Controlled/Improved Access

h. Other

( d. Additional Turn Lanes

- c. Intersection Safety Improvements (i.e. Neck Yoke Road/Catron Blvd.)
- 8. How do you prefer to receive travel updates and notifications?

e. TV news
f. Radio
g. Traveler Message Boards
h. Other



- 1. Why do you choose US16 for your commute? Circle One
  - a. Convenience/ Directness of travel

b. Stopping at locations along the way c. Other

- 2. Do you feel safe driving US16 in this area? a. Yes
- 3. Are there specific locations where you don't feel safe?

The area by Moon Meadows of The stop Light.

- 4. How do you feel about the posted speed limit on US16 in this area?
   a. Too fast
   b. Too slow
   c. Just right
- 5. Do you feel it is easy to commute on US16 (e.g. good signage, easy access

on and off, no congestion)?\_ b. No Cometimes a. Yes

6. How could your experience commuting on US16 be improved?

It is horrible between 73-8 cm

7. Circle the top 3 improvements that would enhance your user experience on a daily basis.

a- Digital Messaging (i.e. weather/road condition warnings)	d. Additional Turn Lanes
b. Variable Speed Limits based upon	e. Roadway Lighting
real-time weather/traffic conditions	<ul> <li>f. Additional Traffic Signals</li> <li>g. Controlled/Improved Access</li> </ul>
(c. Intersection Safety Improvements (i.e. Neck Yoke Road/Catron Blvd.))	h. Other
Q How do you profer to receive trave	
a. Website	l updates and notifications? e. TV news
	•
a. Website	e. TV news
a. Website b. Email	e. TV news f. Radio



## RAPID CITY-AREA Resident/Commuter Survey

- 1. Why do you choose US16 for your commute? Circle One
  - Directness of travel

b. Stopping at locations c. Other along the way

- 2. Do you feel safe driving US16 in this area? a. Yes
- 3. Are there specific locations where you don't feel safe? between fire station and Campground ble of school drop off and dense frequent fog/snow/ice conditions
- 4. How do you feel about the posted speed limit on US16 in this area?
- 5. Do you feel it is easy to commute on US16 (e.g. good signage, easy access on and off, no congestion)?

a. yes

6. How could your experience commuting on US16 be improved?

stoplight b/w Zion and Calvary Luthernan slawer speed limit

- 7. Circle the top 3 improvements that would enhance your user experience on a daily basis.
  - a. Digital Messaging (i.e. weather/road condition warnings)

b, No

d. Additional Turn Lanes

Roadway Lighting

h. Other

Additional Traffic Signals

g. Controlled/Improved Access

- Teal-time weather/traffic conditions
- 8. How do you prefer to receive travel updates and notifications?

a. Website	(T) and
a. website	Ce. PV news
benail	f. Ràdio
c. Social Media	g. Traveler Message Boards
d. Text	h. Other



## RAPID CITY-AREA Resident/Commuter Survey

1. Why do you choose US16 for your commute? Circle One

a Convenience/ Directness of travel WORK off Hwy 16

- b. Stopping at locations c. Other along the way
- 2. Do you feel safe driving US16 in this area? a. Yes b No
- 3. Are there specific locations where you don't feel safe? In kersection @ schools Intersection @ Intersections @ ENCHANTMENT Rd Moon meadows Intersection @ NUKSING facility / Apartment GrowH SPEED! FOG / WEATHER Conductions

 4. How do you feel about the posted speed limit on US16 in this area?

 a. Too fast
 b. Too slow
 c. Just right

5. Do you feel it is easy to commute on US16 (e.g. good signage, easy access on and off, no congestion)?

a Yes

6. How could your experience commuting on US16 be improved? Provide agenadequate fundanes, acceleration lanes haffic signal (based on side traffic)

Fix Cathon speed

b. No

Circle the top 3 improvements that would enhance your user experience on a daily basis.

d. Additional Turn Lanes

Roadway Lighting

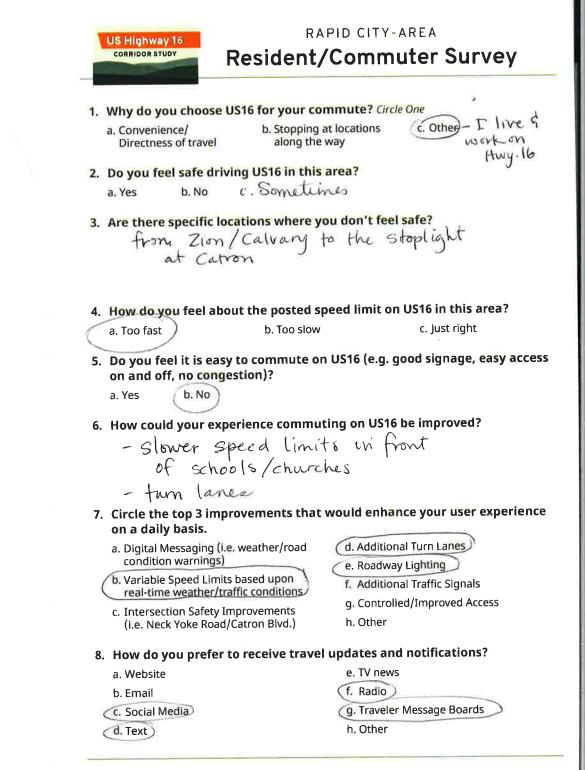
h. Other

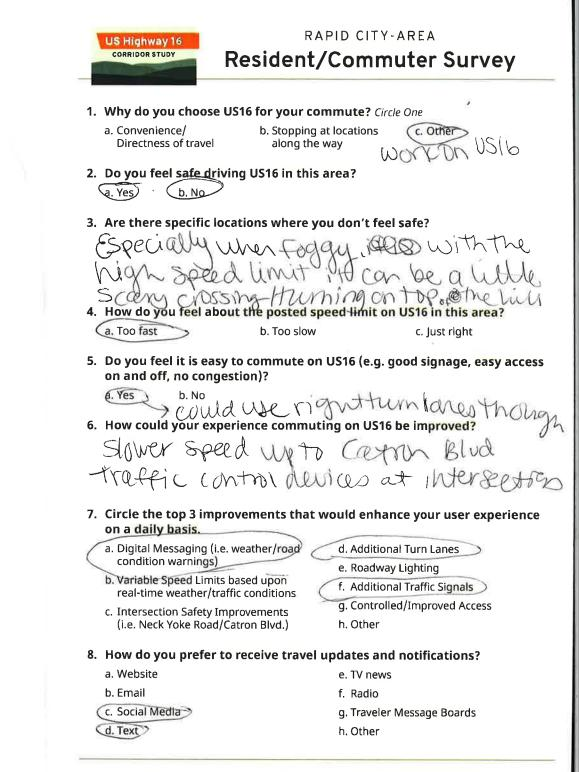
f. Additional Traffic Signals

g. Controlled/Improved Access

- a. Digital Messaging (i.e. weather/road condition warnings)
- b. Variable Speed Limits based upon real-time weather/traffic conditions
- C Intersection Safety Improvements (i.e. Neck Yoke Road/Catron Blvd.)
- 8. How do you prefer to receive travel updates and notifications?

	•
a. Website	e. TV news
(b. Email)	f. Radio
c. Social Media	g. Traveler Message Boards
d. Text	h. Other





Thank you for your input | Learn more at: www.us16corridor.com

RAPID CITY-AREA US Highway 16 CORRIDOR STUDY Resident/Commuter Survey 1. Why do you choose US16 for your commute? Circle One a. Convenience/ b. Stopping at locations c. Other Directness of travel along the way 2. Do you feel safe driving US16 in this area? b. Not at Times a. Yes 3. Are there specific locations where you don't feel safe? One by 2, on a The other 2 a Inter Section al Coha es EIK Vale Rdy Going ~10 ¥ Hull 110 4. How do you feel about the posted speed limit on US16 in this area? 60 1570 b. Too slow a. Too fast c. Just right 5. Do you feel it is easy to commute on US16 (e.g. good signage, easy access on and off, no congestion)? b. No reads TO be a. Yes Sign School ZNA 6. How could your experience commuting on US16 be improved? Clushing hights by Speeds 50 Signs More onle N Warning Light 7. Circle the top 3 improvements that would enhance your user experience on a daily basis. a. Digital Messaging (i.e. weather/road d. Additional Turn Lanes condition warnings) e. Roadway Lighting b. Variable Speed Limits based upon f. Additional Traffic Signals real-time weather/traffic conditions g. Controlled/Improved Access c.)Intersection Safety Improvements h. Other (i.e. Neck Yoke Road/Catron Blvd.) 2 www 20 Ther Churcher 8. How do you prefer to receive travel updates and notifications? (a. Website e. TV news b. Email f. Radio c. Social Media g. Traveler Message Boards d. Text h. Other

US Highway 16	/Commuter Survey
Resident	Commuter Survey
1. Why do you choose US16 for your co	mmute? Circle One
	at locations c. Other
2. Do you feel safe driving US16 in this	area?
3. Are there specific locations where y Carron Blud to F	airmont Blud.
4. How do you feel about the posted s	
<ol><li>Do you feel it is easy to commute o on and off, no congestion)?</li></ol>	n US16 (e.g. good signage, easy acce
I. Yes O. No	
6. How could your experience communication of the c	ating on US16 be improved? 9 ht to Enchantmen
We Circle the top 3 improvements that on a daily basis.	t would enhance your user experienc
a. Digital Messaging (i.e. weather/road	d Additional Turn Lanes
condition warnings) b. Variable Speed Limits based upon	e. Roadway Lighting (f.)Additional Traffic Signals
real-time weather/traffic conditions	g)Controlled/Improved Access
Intersection Safety Improvements (i.e. Neck Yoke Road/Catron Blvd.)	h, Other
8. How do you prefer to receive trave	el updates and notifications?
a. Website	e.)V news
the three will	f. Radio
b, Email	m La Manage Deprede
6, Social <b>Media</b>	g. Traveler Message Boards h. Other

.

2

l

Please return by August 6, 2019. Comments can also be e-mailed to: jonathan.wiegand@hdrinc.com Or visit the website <u>www.us16corridor.com</u> Cunt developers need to the website <u>www.us16corridor.com</u> Cunt developers need to the website <u>www.us16corridor.com</u> Support additional traffic. Infrastructure that the cant of Cunt of Sevelopment net Support additional traffic. Infrastructure that the be put of Bevelopment net	Phone: E-mail:	Kushmere Read from the top of the hill to Molon Weichers. * Dot needs to weigh in an fistare development proposals such as the proposed Apartment (omplex Across from 'Enchanted Hills. Residents Name: total and (omplex Across from 'Enchanted Hills. Residents	Comments: * At the per house Dot seems behind and Veractive Sather than preactive. As the corridor gets busier, frontage	US16 Corridor Study Public Open House Meetings July 23 <sup>rd</sup> , 2019
---	----------------	--	--	---

**Comment Card** 

US Highway 16	RA	PID CITY-	AREA	
	Resident,	/Comm	uter Surv	ev
				-1
1. Why do you choose l	IS16 For your co	manuto 7 Circl	- 0	
a. Convenience/				
Directness of travel	b. Stopping along the		c. Other	
2. Do you feel safe driv	ing US16 in this	area?		
a. Yes b. No	-			
3. Are there specific loo	rations where w	ou don't feel	safo?	
5. Are there specific for	acions where y	ou don't reer	sale:	
4. How do you feel abo	ut the posted sr	eed limit on	IIS16 in this are	22
a. Too fast	b. Too slow	eeu mint on	(c.)ust right	a:
			0	
5. Do you feel it is easy on and off, no conge				
a Yes b No	7		ier. Acces	
World	k. Turn la	nes / AC	centeration	lanes
6. How could your experience commuting on US16 be improved?				
wanter intero	unge deta	scen un	us way	souping
<ol><li>Circle the top 3 improved on a daily basis.</li></ol>	ovements that v	would enhan	ce your user exp	berience
a. Digital Messaging (i.e.	weather/road	d. Additiona	l Turn Lanes	
condition warnings) b. Variable Speed Limits	bacad upon	e. Roadway	Lighting	
real-time weather/traf			l Traffic Signals	
c. Intersection Safety Im (i.e. Neck Yoke Road/C	provements		d/Improved Access	
- (i.e. Neck Toke Road)C	ation bive.)	Upotier P	accertion	lanes
8. How do you prefer to	o receive travel	updates and	notifications?	
(a) Website		e. TV news		
b. Email c. Social Media		(f, Radio	lessage Boards	
d. Text		h. Other	Drupper 12	charld
1 0	enough to t	iqure he	Nessage Boards Drivers B W Weather s16corridor.com	in plants
	our input   Learn r	nore at: www.u	s16corridor.com	traval
indik you for y	ear inpact courts		STOCOTIGOLICOTI	( aver,

	nt/Commuter Survey
1. Why do you choose US16 for you	ur commute? Circle One
	oping at locations c. Other g the way
2. Do you feel safe driving US16 in	this area?
a. Yes (b. No)	
3. Are there specific locations whe Enchanted Fillo to	
4. How do you feel about the post	ed speed limit on US16 in this area? slow c. Just right
on and off, no congestion)? a. Yes b. No 6. How could your experience com Aught turn have	for Enchantment R
<ol> <li>Circle the top 3 improvements t on a daily basis.</li> <li>a. Digital Messaging (i.e. weather/roa</li> </ol>	that would enhance your user experience
condition warnings)	e. Roadway Lighting
<ul> <li>b. Variable Speed Limits based upon real-time weather/traffic conditions</li> </ul>	
c. Intersection Safety Improvements	g. Controlled/Improved Access h. Other
(i.e. Neck Yoke Road/Catron Blvd.)	
(i.e. Neck Yoke Road/Catron Blvd.) 8. How do you prefer to receive tra	avel updates and notifications?
	e. TV news f. Radio



C Other

1. Why do you choose US16 for your commute? Circle One a. Convenience/ b. Stopping at locations

Convenience/ b. Stopping at locations Directness of travel along the way

- 2. Do you feel safe driving US16 in this area?
- 3. Are there specific locations where you don't feel safe?

10

- 4. How do you feel about the posted speed limit on US16 in this area?
- 5. Do you feel it is easy to commute on US16 (e.g. good signage, easy access on and off, no congestion)?



6. How could your experience commuting on US16 be improved?

speed limit lower

- 7. Circle the top 3 improvements that would enhance your user experience on a daily basis.
  - a. Digital Messaging (i.e. weather/road condition warnings)
  - b. Variable Speed Limits based upon real-time weather/traffic conditions
  - c. Intersection Safety Improvements (i.e. Neck Yoke Road/Catron Blvd.)
- d. Additional Turn Lanes e. Roadway Lighting f. Additional Traffic Signals g. Controlled/Improved Access h. Other
- 8. How do you prefer to receive travel updates and notifications?

a. Website	e TV news
b. Email	f. Radio
c Social Media	g. Traveler Message Boards
d. Text	h. Other



c. Other

1. Why do you choose US16 for your commute? Circle One

a. Convenience/ b Directness of travel

b. Stopping at locations along the way

2. Do you feel safe driving US16 in this area?

(b)Yes t	o. No	
	ecific locations where you don' $AE \neq 16 \text{ TATERSECT}$	
570F THAT 5167	MOON MRADOWS reel about the posted speed lin	NEFOED NORSE
a. Too fast	b. Too slow	<b>U</b> ust right
-	t is easy to commute on US16 ( o congestion)? No	e.g. good signage, easy access

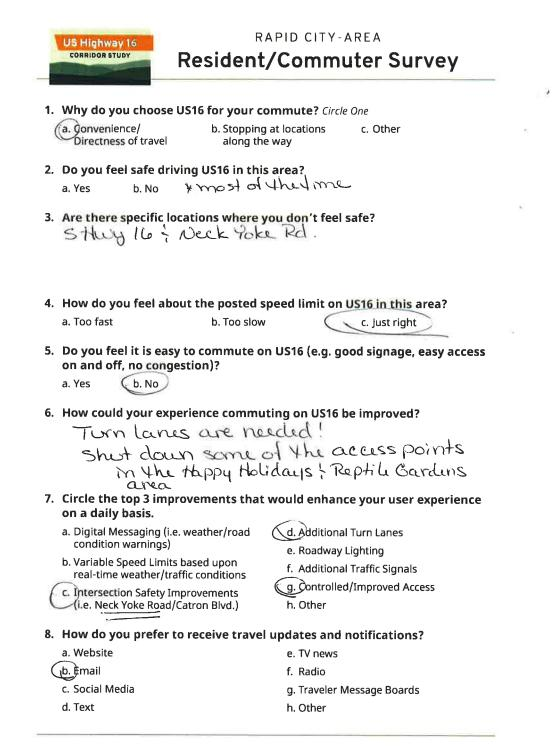
- 6. How could your experience commuting on US16 be improved?
- 7. Circle the top 3 improvements that would enhance your user experience on a daily basis.
  - a. Digital Messaging (i.e. weather/road condition warnings)
  - b. Yariable Speed Limits based upon real-time weather/traffic conditions

(i.e. Neck Yoke Road/Catron Bivd.)

- d. Additional Turn Lanes
- Ce. Roadway Lighting
- f. Additional Traffic Signals g. Controlled/Improved Access
- h. Other

8. How do you prefer to receive travel updates and notifications?

a. Website	e. TV news
(DEmail	f. Radio
c. Social Media	g. Traveler Message Boards
d. Text	h. Other





c. Other

1. Why do you choose US16 for your commute? Circle One

a. <u>Convenience/</u> Directness of travel b. Stopping at locations along the way

2. Do you feel safe driving US16 in this area?

a. Yes b. No


3. Are there specific locations where you don't feel safe?

Porli fit intersec

- How do you feel about the posted speed limit on US16 in this area?
   a. Too fast
   b. Too slow
   c. Just right
- 5. Do you feel it is easy to commute on US16 (e.g. good signage, easy access on and off, no congestion)?

a. Yes (6. No

- 6. How could your experience commuting on US16 be improved?
- 7. Circle the top 3 improvements that would enhance your user experience on a daily basis.



CORRIDOR STUDY RESIDENT/Commuter Surve	Ŷ
1. Why do you choose US16 for your commute? Circle One a. Convenience/ Directness of travel	1.2 1
2. Do you feel safe driving US16 in this area? a. Yes b No	
3. Are there specific locations where you don't feel safe? HWY HA Neck Hoke Muking left hand this of the formation 4. How do you feel about the posted speed limit on US16 in this area a. Too fast b. Too slow c. Just right	turn Jurn Kxpresc
<ul> <li>5. Do you feel it is easy to commute on US16 (e.g. good signage, easy on and off, no congestion)?</li> <li>a. Yes</li> <li>b. No</li> <li>6. How could your experience commuting on US16 be improved?</li> <li>DUID OPVICE ADD</li> </ul>	1
<ul> <li>7. Circle the top 3 improvements that would enhance your user experience on a daily basis.</li> <li>a. Digital Messaging (i.e. weather/road condition warnings)</li> <li>b. Variable Speed Limits based upon real-time weather/traffic conditions</li> <li>c. Intersection Safety Improvements (i.e. Neck Yoke Road/Catron Blvd.)</li> <li>d. Additional Turn Lanes</li> <li>e. Roadway Lighting</li> <li>f. Additional Traffic Signals</li> <li>g. Controlled/Improved Access</li> <li>h. Other</li> </ul>	rience
<ul> <li>8. How do you prefer to receive travel updates and notifications?</li> <li>a. Website</li> <li>b. Email</li> <li>c. Social Media</li> <li>d. Text</li> <li>b. Cher</li> </ul>	*.

RAPID CITY-AREA US Highway 16 CORRIDOR STUDY **Resident/Commuter Survey** 1. Why do you choose US16 for your commute? Circle One a. Gonvenience/ b. Stopping at locations c. Other **Directness** of travel along the way 2. Do you feel safe driving US16 in this area? الهويون a. Yes b. No 3. Are there specific locations where you don't feel safe? 16 Moon Mendous, Awy Neck Yoka Rd/ Hay 16 4. How do you feel about the posted speed limit on US16 in this area? a. Too fast b. Too slow c. Just right 5. Do you feel it is easy to commute on US16 (e.g. good signage, easy access on and off, no congestion)? a. Yes b. No 6. How could your experience commuting on US16 be improved? Signs - "keep Right - Let others Pass" Deccl Lenes at Repfile Gendons 7. Circle the top 3 improvements that would enhance your user experience on a daily basis. a. Digital Messaging (i.e. weather/road (d. Additional Turn Lanes condition warnings) e. Roadway Lighting b. Variable Speed Limits based upon f. Additional Traffic Signals real-time weather/traffic conditions g. Controlled/Improved Access c. Intersection Safety Improvements (i.e. Neck Yoke Road/Catron Blvd.) h. Other 8. How do you prefer to receive travel updates and notifications? a. Website e. TV news b. Email f. Radio c. Social Media g. Traveler Message Boards d. Text) h. Other



# **Resident/Commuter Survey**

1. Why do you choose US16 for your commute? Circle One

a. Convenience/ Directness of travel b. Stopping at locations c. Other along the way

2. Do you feel safe driving US16 in this area?

a. Yes b. No

- 3. Are there specific locations where you don't feel safe?
- 4. How do you feel about the posted speed limit on US16 in this area?

a. Too fast b

b. Too slow

c. Just right (NOW)

5. Do you feel it is easy to commute on US16 (e.g. good signage, easy access on and off, no congestion)?

(a. Yes) b. No But I am familiar with the Road

6. How could your experience commuting on US16 be improved?

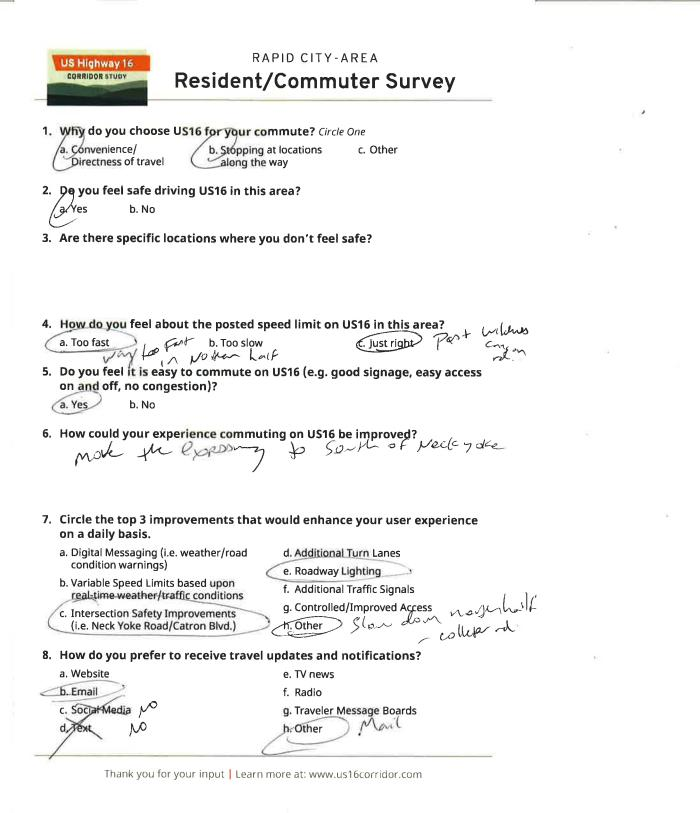
# 7. Circle the top 3 improvements that would enhance your user experience on a daily basis.

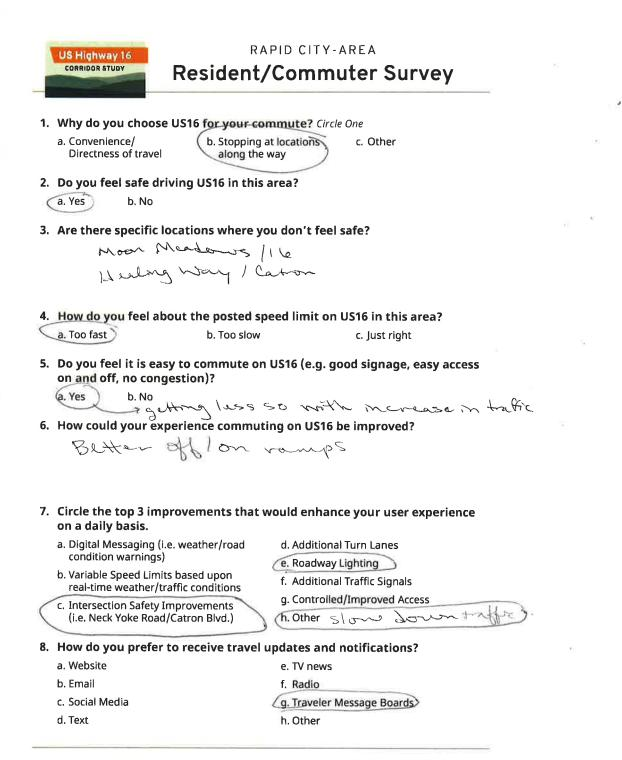
- a. Digital Messaging (i.e. weather/road condition warnings)
  - r/road d. Additional Turn Lanes e. Roadway Lighting
- b. Variable Speed Limits based upon real-time weather/traffic conditions
  - nditions f. Additional Traffic Signals
  - g. Controlled/
- c. Intersection Safety Improvements (i.e. Neck Yoke Road/Catron Blvd.)
- g. Controlled/Improved Access h. Other

#### 8. How do you prefer to receive travel updates and notifications?

a. Websitee. TV newsb. Emailf. Radioc. Social Mediag. Traveler Message Boardsd. Texth. Other

RAPID CITY-AREA US Highway 16 CORRIDOR STUDY **Resident/Commuter Survey** 1. Why do you choose US16 for your commute? Circle One a.<sup>1</sup>Convenience/ b. Stopping at locations c. Other Directness of travel along the way - forten "lat Rapia 2. Do you feel safe driving US16 in this area? (b. No)- somewhat Betw (a. Yes 3. Are there specific locations where you don't feel safe? addressed men in presentation at Brul Vail Forest Service - Jas Star at Bruking area - Jas Star gas station VIL @ McDon overlook set consected 4. How do you feel about the posted speed limit on US16 in this area? a. Too fast b. Too slow c. Just right immediate pul out onto fast raffiz 5. Do you feel it is easy to commute on US16 (e.g. good signage, easy access on and off, no congestion)? a. Yes b. No Mostly yes ble but The Future Very punch Concerns ne? 6. How could your experience commuting on US16 be improved? b. No Keep the BIG VIBION I Use models attack e - Why for safe, Beautiful travel, ease of community the 7. Circle the top 3 improvements that would enhance your user experience on a daily basis on a daily basis. a. Digital Messaging (i.e. weather/road d. Additional Turn Lanes condition warnings) e. Roadway Lighting b. Variable Speed Limits based upon Additional Traffic Signals real-time weather/traffic conditions g. Controlled/Improved Access c. Intersection Safety Improvements (i.e. Neck Yoke Road/Catron Blvd.) h. Other 8. How do you prefer to receive travel updates and notifications? a, Website e. TV news b. Email f. Radio c. Social Media g. Traveler Message Boards d. Text h. Other







## **Resident/Commuter Survey**

1. Why do you choose US16 for your commute? Circle One

a. Convenience/ Directness of travel b. Stopping at locations c. Other along the way

2. Do you feel safe driving US16 in this area?

(D. No ) a. Yes

3. Are there specific locations where you don't feel safe?

ANY indersection from Zions Lutheron Church Hora Nede yoke Rd.

- 4. How do you feel about the posted speed limit on US16 in this area? a. Too fast b. Too slow c. Just right
- 5. Do you feel it is easy to commute on US16 (e.g. good signage, easy access on and off, no congestion)?

ugestion has Ted signofficer b. No) a. Yes

6. How could your experience commuting on US16 be improved?

levelopment along the noad. LONT ENtrance intersections

- 7. Circle the top 3 improvements that would enhance your user experience on a daily basis.
  - a. Digital Messaging (i.e. weather/road condition warnings)
  - b. Variable Speed Limits based upon real-time weather/traffic conditions

c. Intersection Safety Improvements (i.e. Neck Yoke Road/Catron Blvd.)

d. Additional Turn Lanes e. Roadway Lighting f. additional Traffic Signals g. controlled/Improved Access h. Other

#### 8. How do you prefer to receive travel updates and notifications?

a. Website	e. TV news
b. Email	f. Radio
c. Social Media	g. Traveler Message Boards
d. Text	h. Other

CORRIDOR STUDY	Resident/Commuter Survey
1. Why do you choose	US16 for your commute? Circle One
a. Convenience/ Directness of travel	b. Stopping at locations c. Other along the way
2. Do you feel safe dri a. Yes b. No	iving US16 in this area?
3. Are there specific lo Along the Country, 1	Reptile Gorden area, at Bear Moon Meadows Dr.
4. How do you feel ab	out the posted speed limit on US16 in this area?
a. Too fast	b. Too slow c. Just right
on and off, no cong a. Yes b. No	
Accel/Dec	cel lanes Near developed areas,
Lower spec Reptile Gau	d limits Jure - Sept. from dons to stratovim Dr.
	provements that would enhance your user experience
a. Digital Messaging (i. condition warnings)	e. weather/road d. Additional Turn Lanes e. Roadway Lighting
	s based upon f Additional Traffic Signals
b. Variable Speed Limit: real-time weather/tra	affic conditions
	mprovements (g.)Controlled/Improved Access
real-time weather/tra c. htersection Safety Ir (i.e. Neck Yoke Road) 8. How do you prefer	mprovements (g.)Controlled/Improved Access
real-time weather/tra c. hytersection Safety Ir (i.e. Neck Yoke Road) 8. How do you prefer to @Website	mprovements /Catron Blvd.) h. Other
real-time weather/tra c. htersection Safety Ir (i.e. Neck Yoke Road) 8. How do you prefer	mprovements /Catron Blvd.) h. Other to receive travel updates and notifications?
real-time weather/tra c. hytersection Safety Ir (i.e. Neck Yoke Road) 8. How do you prefer to @Website	amic conditions       g.Controlled/Improved Access         mprovements       h. Other         /Catron Blvd.)       h. Other         to receive travel updates and notifications?       e. TV news



c. Other

1. Why do you choose US16 for your commute? Circle One

a. Ponvenience/ Directness of travel b. Stopping at locations along the way

- 2. Do you feel safe driving US16 in this area? a. Yes p. No
- 3. Are there specific locations where you don't feel safe? Proker ville, Repite GAV duns
- 4. How do you feel about the posted speed limit on US16 in this area?
- 5. Do you feel it is easy to commute on US16 (e.g. good signage, easy access on and off, no congestion)?

a. Yes (No) For 3 months

6. How could your experience commuting on US16 be improved? Slower speed CIMITS IN SUM MOR

- 7. Circle the top 3 improvements that would enhance your user experience on a daily basis.
  - a. Digital Messaging (i.e. weather/road condition warnings)
  - b. Variable Speed Limits based upon real-time weather/traffic conditions

c. Intersection Safety Improvements (i.e. Neck Yoke Road/Catron Blvd.) d. Additional Turn Lanes e. Roadway Lighting Additional Traffic Signals g. Controlled/Improved Access h. Other

#### 8. How do you prefer to receive travel updates and notifications?

a. Website	e. TV news
(b)Email	f. Radio
c. Social Media	g. Traveler Message Boards
d. Text	h. Other

US Highway 16	RAPID CITY-AREA
CORRIDOR STUDY Re	esident/Commuter Survey
	6 for your commute? Circle One
a. Convenience/ Directness of travel	b. Stopping at locations c. Other along the way
2. Do you feel safe driving	US16 in this area?
a. Yes b. No	
Are there specific location	ons where you don't feel safe?
US 16 7	CATCON
US 16 +	moon meadows
4. How do you feel about t	he posted speed limit on US16 in this area?
a. Too fast	b. Too slow c. Just right
	- ,g
	commute on US16 (e.g. good signage, easy access
on and off, no congestio	in)?
a. Yes b. No	
6. How could your experie	nce commuting on US16 be improved?
Ctiol	ht at moon Meadows
Stop Lig	MI OLI MOUNT (CAEDUS
	,
	ments that would enhance your user experience
on a daily basis.	
a. Digital Messaging (i.e. wea	ather/road d. Additional Turn Lanes
condition warnings)	e. Roadway Lighting
<ul> <li>b. Variable Speed Limits base real-time weather/traffic c</li> </ul>	
c. Intersection Safety Improv	Controlled/Improved Access
(i.e. Neck Yoke Road/Catro	on Blvd.) h. Other
0	
	ceive travel updates and notifications?
a. Website	e. TV news
b. Email	f. Radio
🤇 c. Social Media 🚽	g. Traveler Message Boards



c. Other

1. Why do you choose US16 for your commute? Circle One

a Convenience/ b. Sto Directness of travel alor

b. Stopping at locations along the way

- 2. Do you feel safe driving US16 in this area? a. Yes b. No
- 3. Are there specific locations where you don't feel safe?

Entrance to Croell Gravel Pit-trucks loaded with gravel pulling out onto USIB

- How do you feel about the posted speed limit on US16 in this area?
   a. Too fast
   b. Too slow
   c. Just right
- 5. Do you feel it is easy to commute on US16 (e.g. good signage, easy access on and off, no congestion)?

a. Yes (b. No)

6. How could your experience commuting on US16 be improved?

reflective lighting improved at access roads, example Wilderness Canyon Road; for night driving

# 7. Circle the top 3 improvements that would enhance your user experience on a daily basis.

- a. Digital Messaging (i.e. weather/road condition warnings)
- b. Variable Speed Limits based upon real-time weather/traffic conditions

c. Intersection Safety Improvements (i.e. Neck Yoke Road/Catron Blvd.) e. Roadway Lighting f. Additional Traffic Signals g. Controlled/Improved Access h. Other

d. Additional Turn Lanes

8. How do you prefer to receive travel updates and notifications?

a	a. Website	C	e. TV news
< ţ	b. Email		f. Radio
c	. Social Media		g. Traveler Message Boards
c	l. Text		h. Other

CORRIDOR STUDY Resider	nt/Commuter Survey
1. Why do you choose US16 for your	<b>commute?</b> Circle One
	ing at locations c. Other the way
2. Do you feel safe driving US16 in t a. Yes b. No	his area?
3. Are there specific locations when Neck Yoke Interce Busted Five Locat Going up hill head	ction
4. How do you feel about the posted a. Too fast b. Too sl	d speed limit on US16 in this area?
5. Do you feel it is easy to commute on and off, no congestion)? a. Yes b. No	e on US16 (e.g. good signage, easy access
6. How could your experience comm Turning Lanes Limit Business I From Rep F. & Gurde	nuting on US16 be improved? Deatron on Will was to Bear Country. Should be none-
	at would enhance your user experience
a. Digital Messaging (i.e. weather/road condition warnings)	Additional Turn Lanes e. Roadway Lighting
<ul> <li>b. Variable Speed Limits based upon real-time weather/traffic conditions</li> </ul>	f. Additional Traffic Signals
C. Intersection Safety Improvements (i.e. Neck Yoke Road/Catron Blvd.)	Gcontrolled/Improved Access h. Other
	vel updates and notifications?
8. How do you prefer to receive trav	
8. How do you prefer to receive trav a. Website	e. TV news
<ol> <li>How do you prefer to receive trav a. Website</li> <li>b. Email</li> </ol>	•



c. Other

1. Why do you choose US16 for your commute? Circle One

a. Convenience/ Directness of travel

b. Stopping at locations along the way

2. Do you feel safe driving US16 in this area? a. Yes b. No

3. Are there specific locations where you don't feel safe?

mender Cation

- 4. How do you feel about the posted speed limit on US16 in this area? a. Too fast b. Too slow (c. Just right)
- 5. Do you feel it is easy to commute on US16 (e.g. good signage, easy access on and off, no congestion)?

a. Yes b. No

6. How could your experience commuting on US16 be improved?

Cation Overgrang con 16/

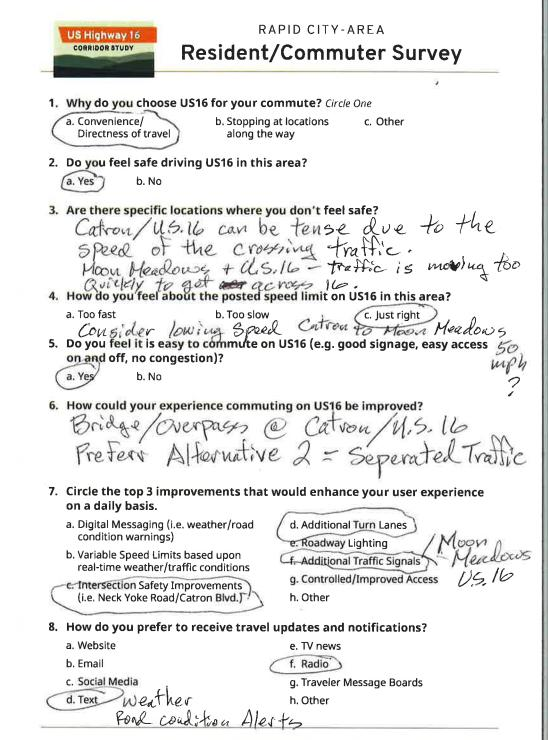
- 7. Circle the top 3 improvements that would enhance your user experience on a daily basis.
  - a. Digital Messaging (i.e. weather/road condition warnings)
  - b. Variable Speed Limits based upon real-time weather/traffic conditions

c. Intersection Safety Improvements (i.e. Neck Yoke Road/Catron Blvd.) e. Roadway Lighting f. Additional Traffic Signals وح Controlled/Improved Access h. Other

d Additional Turn Lanes

8. How do you prefer to receive travel updates and notifications?

a. Website	e. TV news
(b. Email	f. Radio
c. Social Media	g. Traveler Message Boards
d. Text	h. Other



er loke Rd this area? right age, easy access
this area? right age, easy access
right age, easy access
wod2
tersection
tersection
user experience
es
gnals
ed Access
tions?
oards

Thank you for your input | Learn more at: www.us16corridor.com

(over)

currently there are 3 extrance/ exits from Reptile Gardens Close the one directly across From Neck Yoke Rd.

also direct traffic turning right from Neck Yoke onto US16: use one of the other intersections along the frontage road of the camp ground.



1. Why do you choose US16 for your commute? Circle One

(a. Convenience/ Directness of travel

b. No

a. Yes

b. Stopping at locations along the way

c. Other I live there

2. Do you feel safe driving US16 in this area?

Most of the firme 3. Are there specific locations where you don't feel safe? Lecess aceci

- 4. How do you feel about the posted speed limit on US16 in this area? a. Too fast b. Too slow c. Just right
- 5. Do you feel it is easy to commute on US16 (e.g. good signage, easy access on and off, no congestion)? a. Yeş b. No
- 6. How could your experience commuting on US16 be improved?

yper la lipert

- 7. Circle the top 3 improvements that would enhance your user experience on a daily basis.
  - a. Digital Messaging (i.e. weather/road condition warnings)
  - b. Variable Speed Limits based upon real-time weather/traffic conditions
- d. Additional Turn Lanes e. Roadway Lighting
- f. Additional Traffic Signals g. Controlled/Improved Access
- c. Intersection Safety Improvements (i.e. Neck Yoke Road/Catron Blvd.)
- h. Other
- 8. How do you prefer to receive travel updates and notifications?
- a. Website e. TV news b. Email f. Radio c. Social Media g. Traveler Message Boards d. Text h. Other

Thank you for your input | Learn more at: www.us16corridor.com



**Resident/Commuter Survey** 

- 1. Why do you choose US16 for your commute? Circle One
  - a. Convenience/ Directness of travel

b. Stopping at locations along the way



2. Do you feel safe driving US16 in this area?



- 3. Are there specific locations where you don't feel safe?
- 4. How do you feel about the posted speed limit on US16 in this area? a. Too fast b. Too slow q. Just right
- 5. Do you feel it is easy to commute on US16 (e.g. good signage, easy access on and off, no congestion)?
   (a. Yes)
   b. No
- 6. How could your experience commuting on US16 be improved?
- 7. Circle the top 3 improvements that would enhance your user experience on a daily basis.
  - a. Digital Messaging (i.e. weather/road condition warnings)
  - b. Variable Speed Limits based upon real-time weather/traffic conditions

(i.e. Neck Yoke Road/Catron Blvd.)

- c. Intersection Safety Improvements
- f. Additional Traffic Signals g. Controlled/Improved Access

d. Additional Turn Lanes

e. Roadway Lighting

h. Other

8. How do you prefer to receive travel updates and notifications?

a. Website	e. TV news
b. Email	f. Radio
C. Social Media	g. Traveler Message Boards
d. Text	h. Other



## **Resident/Commuter Survey**

1. Why do you choose US16 for your commute? Circle One

a. Convenience/ Directness of travel b. Stopping at locations c. Other along the way

2. Do you feel safe driving US16 in this area?

a. Yes 🔵 b. No

3. Are there specific locations where you don't feel safe?

Reptule Gardens

4. How do you feel about the posted speed limit on US16 in this area?

a. Too fast

b. Too slow

C. Just right

5. Do you feel it is easy to commute on US16 (e.g. good signage, easy access on and off, no congestion)?

a. Yes b. No

6. How could your experience commuting on US16 be improved?

Limited access

- 7. Circle the top 3 improvements that would enhance your user experience on a daily basis.
  - a) Digital Messaging (i.e. weather/road condition warnings)
  - b. Variable Speed Limits based upon real-time weather/traffic conditions

(c. Intersection Safety Improvements

(i.e. Neck Yoke Road/Catron Blvd.)

- d. Additional Turn Lanes
- e. Roadway Lighting
- f. Additional Traffic Signals
  - g. Controlled/Improved Access
  - h. Other

8. How do you prefer to receive travel updates and notifications?

a. Website e. V news b. Email f. Radio c. Social Media g. Traveler Message Boards d. Text h. Other

RAPID CITY-AREA **US Highway 16** CORRIDOR STUDY **Resident/Commuter Survey** 1. Why do you choose US16 for your commute? Circle One a. convenience/ b. Stopping at locations c. Other Directness of travel along the way 2. Do you feel safe driving US16 in this area? a. Yes a. Yes b. No Depends on time of days. 3. Are there specific locations where you don't feel safe? b. No 4. How do you feel about the posted speed limit on US16 in this area? a. Too fast b. Too slow c. Just right 5. Do you feel it is easy to commute on US16 (e.g. good signage, easy access on and off, no congestion)? b. No a. Yes How could your experience commuting on US16 be improved. 7. Circle the top 3 impr ovements that would enhance your user experience on a daily basis. a. Digital Messaging (i.e. weather/road d. Additional Turn Lanes condition warnings) e. Roadway Lighting b. Variable Speed Limits based upon f. Additional Traffic Signals 2 real-time weather/traffic conditions g. Controlled/Improved Access C. Intersection Safety Improvements (i.e. Neck Yoke Road/Catron Blvd.) h. Other 8. How do you prefer to receive travel updates and notifications? a Website e. TV news b. Email f. Radio g Traveler Message Boards c. Social Media d. Text h. Other

Thank you for your input | Learn more at: www.us16corridor.com



**Resident/Commuter Survey** 

- 1. Why do you choose US16 for your commute? Circle One
  - a. Convenience/ Directness of travel

a. Yes

b. Stopping at locations c. Other along the way

2. Do you feel safe driving US16 in this area?

(b. No) At specific locations, No.

- 3. Are there specific locations where you don't feel safe?
  - Cotton /Hwy 14 intersection

# Reptile Cardenr/Hatt Ranch access points

- 4. How do you feel about the posted speed limit on US16 in this area?
- a. Too fast b. Too slow c. Just right
  5. Do you feel it is easy to commute on US16 (e.g. good signage, easy access on and off, no congestion)?
  (a. Yes) b. No
- 6. How could your experience commuting on US16 be improved?

# 7. Circle the top 3 improvements that would enhance your user experience on a daily basis.

d. Additional Turn Lanes

f. Additional Traffic Signals

g. Controlled/Improved Access

e. Roadway Lighting

h. Other

- a. Digital Messaging (i.e. weather/road condition warnings)
- b. Variable Speed Limits based upon real-time weather/traffic conditions
- c. Intersection Safety Improvements (i.e. Neck Yoke Road/Catron Blvd.)
- 8. How do you prefer to receive travel updates and notifications?

a. Website	e. TV news
b. Email	f. Radio
c. Social Media	g. Traveler Message Boards
d. Text	h. Other

CORRIDOR STUDY Residen	t/Commuter Survey
1. Why do you choose US16 for your	commute? Circle One
	ng at locations c. Other
	the way
D. D for the first definition USAC in th	
2. Do you feel safe driving US16 in th	his area?
a. Yes b. No	
3. Are there specific locations where	e you don't feel safe?
Catron Inters	pelian Tromis
TUNN OFR tof	Pires Tation
N ARRA ROMA	in and and access Pd tra
3. Are there specific locations where Catron Inters Turn off to t X Access Or Mo 4. How do you feel about the posted	on mescales ra
a. Too fast b. Too sid	ow c. Just right <sup>7</sup>
5. Do you feel it is easy to commute	on US16 (e.g. good signage, easy acce
on and off, no congestion)?	
a. Yes b. No	
a. Yes b. No	
	aution on US16 ho improved?
	nuting on US16 be improved?
	nuting on US16 be improved?
6. How could your experience comm Locals weed 1 Taurists who are	obe palied w/
	obe palied w/
6. How could your experience comm Locals when and t Tourists who are Turn - speed	obe patient w/ eunsere where limits, elc.
6. How could your experience comm Locals when and t Tourists who are Turn - speed	obe patient w/ eunsere where limits, elc.
<ul> <li>6. How could your experience comm Locals used 1 Tourists who are Turn - speed</li> <li>7. Circle the top 3 improvements the on a daily basis.</li> <li>a. Digital Messaging (i.e. weather/road</li> </ul>	obe patient w/ eunsere where limits, elc.
<ul> <li>6. How could your experience comm Locals used 1 Tourists who are Turn - speed</li> <li>7. Circle the top 3 improvements the on a daily basis.</li> <li>a. Digital Messaging (i.e. weather/road condition warnings)</li> </ul>	a be palled w/ 2 UN Selve where 1.mits, ele. at would enhance your user experience
<ul> <li>6. How could your experience comm Locals used 1 Tourists who are Turn - speed</li> <li>7. Circle the top 3 improvements the on a daily basis.</li> <li>a. Digital Messaging (i.e. weather/road condition warnings)</li> <li>b. Variable Speed Limits based upon</li> </ul>	d. Additional Turn Lanes
<ul> <li>6. How could your experience comm Locals used 1 Tourists who are Turn - speed</li> <li>7. Circle the top 3 improvements the on a daily basis.</li> <li>a. Digital Messaging (i.e. weather/road condition warnings)</li> <li>b. Variable Speed Limits based upon real-time weather/traffic conditions</li> </ul>	d. Additional Turn Lanes e. Roadway Lighting
<ul> <li>6. How could your experience comm Locals used 1 Tourists who are Turn - speed</li> <li>7. Circle the top 3 improvements the on a daily basis.</li> <li>a. Digital Messaging (i.e. weather/road condition warnings)</li> <li>b. Variable Speed Limits based upon</li> </ul>	a be palled where a would enhance your user experienc d. Additional Turn Lanes e. Roadway Lighting f. Additional Traffic Signals
<ul> <li>6. How could your experience comm Local S ward I Tourists who are Tourists who are to a daily basis. a. Digital Messaging (i.e. weather/road condition warnings) b. Variable Speed Limits based upon real-time weather/traffic conditions C. Intersection Safety Improvements (i.e. Neck Yoke Road/Catron Blvd.)</li> </ul>	d. Additional Turn Lanes e. Roadway Lighting f. Additional Traffic Signals g. Controlled/Improved Access h. Other
<ul> <li>6. How could your experience comm Locals used Tourists who are Turn - speed</li> <li>7. Circle the top 3 improvements the on a daily basis. <ul> <li>a. Digital Messaging (i.e. weather/road condition warnings)</li> <li>b. Variable Speed Limits based upon real-time weather/traffic conditions</li> <li>c. Intersection Safety Improvements (i.e. Neck Yoke Road/Catron Blvd.)</li> </ul> </li> <li>8. How do you prefer to receive travelage of the speed travelage of the speed travelage of the speed travelage of the speed of the</li></ul>	d. Additional Turn Lanes e. Roadway Lighting f. Additional Traffic Signals g. Controlled/Improved Access h. Other
<ul> <li>6. How could your experience comm Local 3 march 1 Tourists who are Tourists who are the are to a daily basis. a. Digital Messaging (i.e. weather/road condition warnings) b. Variable Speed Limits based upon real-time weather/traffic conditions c. Intersection Safety Improvements (i.e. Neck Yoke Road/Catron Blvd.) 8. How do you prefer to receive trav a Website</li> </ul>	d. Additional Turn Lanes e. Roadway Lighting f. Additional Traffic Signals g. Controlled/Improved Access h. Other vel updates and notifications? e. TV news
<ul> <li>6. How could your experience comm Locals used Tourists who are Turn - speed</li> <li>7. Circle the top 3 improvements the on a daily basis. <ul> <li>a. Digital Messaging (i.e. weather/road condition warnings)</li> <li>b. Variable Speed Limits based upon real-time weather/traffic conditions</li> <li>c. Intersection Safety Improvements (i.e. Neck Yoke Road/Catron Blvd.)</li> </ul> </li> <li>8. How do you prefer to receive travelage of the speed travelage of the speed travelage of the speed travelage of the speed of the</li></ul>	d. Additional Turn Lanes e. Roadway Lighting f. Additional Traffic Signals g. Controlled/Improved Access h. Other

Slower speedstown Cathon INTO R.C.

6

RAPID CITY-AREA US Highway 16 CORRIDOR STUDY **Resident/Commuter Survey** 1. Why do you choose US16 for your commute? Circle One (a.)Convenience/ b. Stopping at locations c. Other Directness of travel along the way have to 2. Do you feel safe driving US16 in this area? exceptuchen ede le a, Yes b. No and allo H acceltation generally 3. Are there specific locations where you don't feel safe? like Storewalls (the area be tour + BH Electric) 4. How do you feel about the posted speed limit on US16 in this area? a.)Too fast from b. Too slow c. Just right a noo tast from b. too slow (c. just right to un to BH Electric
 5. Do you feel it is easy to commute on US16 (e.g. good signage, easy access Societ). on and off, no congestion)? (D. NO) when northbound and reading 6. How could your experience commuting on US16 be improved? When a. Yes nginto \_+ -US northbound L (Stonewall welstride businesses 7. Circle the top(3) improvements that would enhance your user experience on a daily basis. a. Digital Messaging (i.e. weather/road d. Additional Turn Lanes condition warnings) e. Roadway Lighting b. Variable Speed Limits based upon (f.)Additional Traffic Signals real-time weather/traffic conditions g. Controlled/Improved Access c)Intersection Safety Improvements h. Other (i.e. Neck Yoke Road/Catron Blvd.) 8. How do you prefer to receive travel updates and notifications? a. Website e. TV news b. Email f. Radio (c.)Social Media (g) Traveler Message Boards (d)Text h. Other

Thank you for your input Learn more at:	www.us16corridor.com
South of Catron intersection lyits heally throw tourists	fala leap - The standad



**Resident/Commuter Survey** 

- 1. Why do you choose US16 for your commute? Circle One
  - a. Convenience/ Directness of travel
- b. Stopping at locations c. Other along the way
- 2. Do you feel safe driving US16 in this area? a. Yes b. No
- 3. Are there specific locations where you don't feel safe?

INTERSECTION CATRON

4. How do you feel about the posted speed limit on US16 in this area? Too fast c. Just right

-	a.	100	tas	st	
-	200			_	

b. Too slow

5. Do you feel it is easy to commute on US16 (e.g. good signage, easy access on and off, no congestion)?

ć	a. Yes)	b. No
10		

- 6. How could your experience commuting on US16 be improved?
- 7. Circle the top 3 improvements that would enhance your user experience on a daily basis.
  - a. Digital Messaging (i.e. weather/road condition warnings)

c. Intersection Safety Improvements (i.e. Neck Yoke Road/Catron Blvd.)

- b. Variable Speed Limits based upon real-time weather/traffic conditions
- d. Additional Turn Lanes e. Roadway Lighting
- f. Additional Traffic Signals
- g. Controlled/Improved Access
- h. Other

8. How do you prefer to receive travel updates and notifications?

a. Website	e. TV news
b. Email	f. Radio
c. Social Media	g. Traveler Message Boards
d. Text	h. Other



**Resident/Commuter Survey** 

1. Why do you choose US16 for your commute? Circle One

(a. convenience/ Directness of travel

b. No

b. Stopping at locations c. Other along the way

2. Do you feel safe driving US16 in this area?

3. Are there specific locations where you don't feel safe?

Huy 16 + CAtron BLVd Huy 16 + Promise Rd

- 4. How do you feel about the posted speed limit on US16 in this area?

   a. Too fast
   b. Too slow
- 5. Do you feel it is easy to commute on US16 (e.g. good signage, easy access on and off, no congestion)?

b. No Except Afenilocation a/Yes

6. How could your experience commuting on US16 be improved?

TURN LANES@ Hwy 16 + Promise Rocal

7. Circle the top 3 improvements that would enhance your user experience on a daily basis.

d)Additional Turn Lanes

f. Additional Traffic Signals

g. Controlled/Improved Access

é. Roadway Lighting

h. Other

- a. Digital Messaging (i.e. weather/road condition warnings)
- b. Variable Speed Limits based upon real-time weather/traffic conditions
- c. Intersection Safety Improvements (i.e. Neck Yoke Road/Catron Blvd.)
- 8. How do you prefer to receive travel updates and notifications?

a. Website	e. TV news
b. Email	f. Radio
c. Social Media	g. Traveler Message Boards
(d.)Text	h. Other

RAPID CITY-AREA US Highway 16 CORRIDOR STUDY **Resident/Commuter Survey** 1. Why do you choose US16 for your commute? Circle One c. Other a. Convenience/ b. Stopping at locations Directness of travel along the way 2. Do you feel safe driving US16 in this area? a. Yes b. No 3. Are there specific locations where you don't feel safe? 4. How do you feel about the posted speed limit on US16 in this area? a. Too fast b. Too slow c. Just right 5. Do you feel it is easy to commute on US16 (e.g. good signage, easy access on and off, no congestion)? a. Yes b. No 6. How could your experience commuting on US16 be improved? 7. Circle the top 3 improvements that would enhance your user experience on a daily basis. a. Digital Messaging (i.e. weather/road (d. Additional Turn Lanes condition warnings) e. Roadway Lighting b. Variable Speed Limits based upon 1 Additional Traffic Signals real-time weather/traffic conditions g. Controlled/Improved Access c. Intersection Safety Improvements h. Other (i.e. Neck Yoke Road/Catron Blvd.) 8. How do you prefer to receive travel updates and notifications? a. Website e. TV news b. Email) f. Radio c. Social Media g. Traveler Message Boards d. Text h. Other



**Resident/Commuter Survey** 

1. Why do you choose US16 for your commute? Circle One

Convenience/ Directness of travel

- b. Stopping at locations c. Other along the way
- 2. Do you feel safe driving US16 in this area? a. Yes bNo
- 3. Are there specific locations where you don't feel safe?

Catron. 16 entresection

- 4. How do you feel about the posted speed limit on US16 in this area?
   a. Too fast
   b. Too slow
   C. Just right
- 5. Do you feel it is easy to commute on US16 (e.g. good signage, easy access on and off, no congestion)?
  - a. Yes 💿No
- 6. How could your experience commuting on US16 be improved?
- 7. Circle the top 3 improvements that would enhance your user experience on a daily basis.

d. Additional Turn Lanes

f. Additional Traffic Signals

g. Controlled/Improved Access

e. Roadway Lighting

h. Other

- a. Digital Messaging (i.e. weather/road condition warnings)
- b. Variable Speed Limits based upon real-time weather/traffic conditions
- c. Intersection Safety Improvements (i.e. Neck Yoke Road/Catron Blvd.)

8. How do you prefer to receive travel updates and notifications?

a. Website	(e) TV news
b. Email	Radio
c. Social Media	g. Traveler Message Boards
d. Text	h. Other



1. Why do you choose US16 for your commute? Circle One

Convenience/ Directness of travel

b. Stopping at locations c. Other along the way

- 2. Do you feel safe driving US16 in this area?
- 3. Are there specific locations where you don't feel safe? Where the bridges are for Keystone

Rockerville

- 4. How do you feel about the posted speed limit on US16 in this area? a. Too fast b. Too slow (c. Just right)
- 5. Do you feel it is easy to commute on US16 (e.g. good signage, easy access on and off, no congestion)?

(a. Yes) b. No

6. How could your experience commuting on US16 be improved?

could be better s not posted often limits she 7. Circle the top 3 improvements that would enhance your user experience on a daily basis. a. Digital Messaging (i.e. weather/road d. Additional Turn Lanes condition warnings) e. Roadway Lighting )at interse tids b. Variable Speed Limits based upon f. Additional Traffic Signals real-time weather/traffic conditions g. Controlled/Improved Access Intersection Safety Improvements h. Other (i.e. Neck Yoke Road/Catron Blvd.) 8. How do you prefer to receive travel updates and notifications? a. Website e. TV news (

b. Email	(f. Radio)
c. Social Media	g. Traveler Message Boards
d. Text	h. Other



c. Other

- 1. Why do you choose US16 for your commute? Circle One
  - Directness of travel

b. Stopping at locations along the way

- 2. Do you feel safe driving US16 in this area?
- 3. Are there specific locations where you don't feel safe?
- 4. How do you feel about the posted speed limit on US16 in this area? a. Too fast b. Too slow Just right
- 5. Do you feel it is easy to commute on US16 (e.g. good signage, easy access on and off, no congestion)?

a. Yes b. No

How could your experience commuting on US16 be improved? ,

7. Circle the top 3 in hat would enhance your user experi on a daily basis. a. Digital Messaging (i.e. weather/road d. Additional Turn Lanes condition warnings) e Roadway Lighting b. Variable Speed Limits based upon f. Additional Traffic Signals real-time weather/traffic conditions g. Controlled/Improved Access c. Intersection Safety Improvements h. Other (i.e. Neck Yoke Road/Catron Blvd.)

8. How do you prefer to receive travel updates and notifications?

a. Website	e. TV news
(b. Email )	f. Radio
c. Social Media	g. Traveler Message Boards
d. Text	h. Other

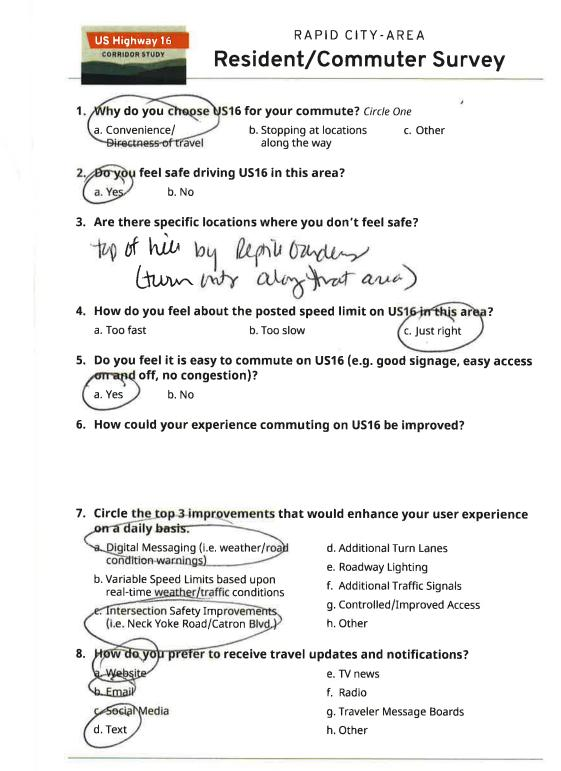


- 1. Why do you choose US16 for your commute? Circle One a. Convenience/ b. Stopping at locations c. Other birectness of travel along the way 2. Do you feel safe driving US16 in this area? b. No a. Yes 3. Are there specific locations where you don't feel safe? 4. How do you feel about the posted speed limit on US16 in this area? a. Too fast b. Too slow Just right c. on and off, no congestion)? a. Yes b. No 6. How could your experience commuting on US16 be improved? on a daily basis. (a. Digital Messaging (i.e. weather/road d. Additional Turn Lanes condition warnings) e-Roadway Lighting b. Variable Speed Limits based upon f. Additional Traffic Signals real-time weather/traffic conditions g. Controlled/Improved Access Intersection Safety Improvements C. h. Other (i.e. Neck Yoke Road/Catron Blvd.) 8. How do you prefer to receive travel updates and notifications?

  - 5. Do you feel it is easy to commute on US16 (e.g. good signage, easy access

Why do you push everyone to Keystone prior to Keystore why? Not much pointing them to Hill City 7. Circle the top 3 improvements that would enhance your user experience

ą. Website	e. TV news
a. Website bEmail	f. Radio
c. Social Media	g. Traveler Message Boards
c. Social Media d. Text	h. Other





c. Other

1. Why do you choose US16 for your commute? Circle One

a. Convenience/ Directness of travel b. Stopping at locations along the way

2. Do you feel safe driving US16 in this area?

b, No

a. Yes

3. Are there specific locations where you don't feel safe? Would like to ple DOT up

a une Cut Dangerbus ) when 0 10 4. How do you feel about the posted speed limit on US16 in this area? a Too fast b. Too slow c. Just right Clover to H.C

- 5. Do you feel it is easy to commute on US16 (e.g. good signage, easy access on and off, no congestion)?
   (a.)res b. No
- 6. How could your experience commuting on US16 be improved?
- 7. Circle the top 3 improvements that would enhance your user experience on a daily basis.

(a.)Digital Messaging (i.e. weather/road condition warnings)

- D Variable Speed Limits based upon real-time weather/traffic conditions
- c. Intersection Safety Improvements (i.e. Neck Yoke Road/Catron Blvd.)
- h. Other

(d)Additional Turn Lanes

f. Additional Traffic Signals

g. Controlled/Improved Access

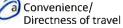
e. Roadway Lighting

8. How do you prefer to receive travel updates and notifications?

a. Website	e. TV news
(b)Email	f. Radio
c. Social Media	g. Traveler Message Boards
(d) Text	h. Other



1. Why do you choose US16 for your commute? Circle One



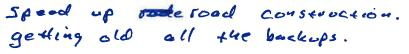
b. Stoppin ravel along th

b. Stopping at locations c. Other along the way

- 2. Do you feel safe driving US16 in this area?
- 3. Are there specific locations where you don't feel safe?
- 4. How do you feel about the posted speed limit on US16 in this area?
   a. Too fast
   b. Too slow
   C. Just right
- 5. Do you feel it is easy to commute on US16 (e.g. good signage, easy access on and off, no congestion)?

(a)Yes b. No

6. How could your experience commuting on US16 be improved?



- 7. Circle the top 3 improvements that would enhance your user experience on a daily basis.
  - a. Digital Messaging (i.e. weather/road condition warnings)
  - b. Variable Speed Limits based upon real-time weather/traffic conditions
- d. dditional Turn Lanes e. loadway Lighting

h. Other

- f. Additional Traffic Signals q. Controlled/Improved Access
- c. Intersection Safety Improvements (i.e. Neck Yoke Road/Catron Blvd.)
- 8. How do you prefer to receive travel updates and notifications?

a. Website	<b>OTV</b> news
b. Email	f. Radio
c. Social Media	g. Traveler Message Boards
付 Text	h. Other



c. Other

1. Why do you choose US16 for your commute? Circle One

a Convenience/ Directness of travel b. Stopping at locations along the way

- 2.—Do you feel safe driving US16 in this area? (a.)Yes b. No
- 3. Are there specific locations where you don't feel safe? N = 0
- 4. How do you feel about the posted speed limit on US16 in this area? a. Too fast c. Just right
- 5. Do you feel it is easy to commute on US16 (e.g. good signage, easy access on and off, no congestion)?



- 6. How could your experience commuting on US16 be improved? Less OONStruction
- 7. Circle the top 3 improvements that would enhance your user experience on a daily basis.

a. Digital Messaging (i.e. weather/road condition warnings)

b. No

b. Variable Speed Limits based upon real-time weather/traffic conditions e. Roadway Lighting f. Additional Traffic Signals g. controlled/Improved Access n. Other

d Additional Turn Lanes

- c. Intersection Safety Improvements (i.e. Neck Yoke Road/Catron Blvd.)
- 8. How do you prefer to receive travel updates and notifications?

a. Website	e. TV news
b. Email	f. Radio
c. Social Media	g. Traveler Message Boards
d.Text	h. Other



- 1. Why do you choose US16 for your commute? Circle One
  - a. Convenience/ Directness of travel
- b. Stopping at locations along the way
  - s 🕢 Other
- 2. Do you feel safe driving US16 in this area?
- 3. Are there specific locations where you don't feel safe?



b. No

- 4. How do you feel about the posted speed limit on US16 in this area? a. Too fast b. Too slow
- 5. Do you feel it is easy to commute on US16 (e.g. good signage, easy access on and off, no congestion)?



6. How could your experience commuting on US16 be improved?

More Double Lence Delwood Hill C. MY + Ropel

## 7. Circle the top 3 improvements that would enhance your user experience on a daily basis.

- a. Digital Messaging (i.e. weather/road condition warnings)
- b. Variable Speed Limits based upon real-time weather/traffic conditions

(i.e. Neck Yoke Road/Catron Blvd.)

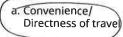
c. Intersection Safety Improvements

- d. Additional Turn Lanes
- e. Roadway Lighting
- f. Additional Traffic Signals
- g. Controlled/Improved Access
- h. Other
- 8. How do you prefer to receive travel updates and notifications?

e. TV news
f. Radio
g. Traveler Message Boards
h. Other



1. Why do you choose US16 for your commute? Circle One



b. Stopping at locations c. Other along the way

2. Do you feel safe driving US16 in this area?

3. Are there specific locations where you don't feel safe?

- How do you feel about the posted speed limit on US16 in this area?
   a. Too fast
   b. Too slow
   c. Just right
- 5. Do you feel it is easy to commute on US16 (e.g. good signage, easy access on and off, no congestion)?



6. How could your experience commuting on US16 be improved?

## 7. Circle the top 3 improvements that would enhance your user experience on a daily basis.

a. Digital Messaging (i.e. weather/road condition warnings)

b. No

b. Variable Speed Limits based upon real-time weather/traffic conditions

(i.e. Neck Yoke Road/Catron Blvd.)

- d. Additional Turn Lanes e. Roadway Lighting
- f. Additional Traffic Signals
- c. Intersection Safety Improvements g. Controlled/Improved Access
  - h. Other
- 8. How do you prefer to receive travel updates and notifications?

a. Website	e. TV news
b. Email	f. Radio
c, Social Media	g. Traveler Message Boards
d. Text	h. Other



c. Other

1.	Why do	you choose	US16 for yo	ur commute?	Circle One

- (a. Convenience/ Directness of travel
- b. Stopping at locations along the way
- 2. Do you feel safe driving US16 in this area?
- 3. Are there specific locations where you don't feel safe?
- 4. How do you feel about the posted speed limit on US16 in this area? a. Too fast b. Too slow
- 5. Do you feel it is easy to commute on US16 (e.g. good signage, easy access on and off, no congestion)? a. Yes b. No
- 6. How could your experience commuting on US16 be improved?

## 7. Circle the top 3 improvements that would enhance your user experience on a daily basis.

d. Additional Turn Lanes

f. Additional Traffic Signals

g. Controlled/Improved Access

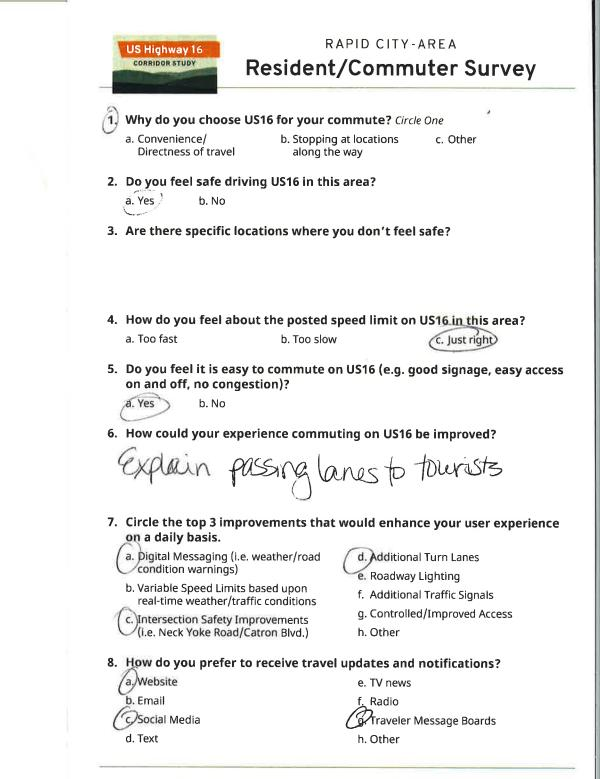
e. Roadway Lighting

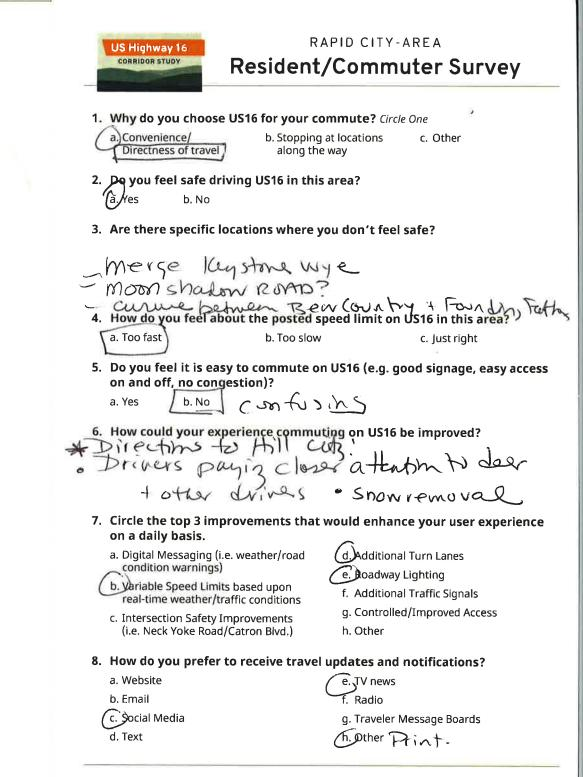
h. Other

- a. Digital Messaging (i.e. weather/road condition warnings)
- b. Variable Speed Limits based upon real-time weather/traffic conditions
- C. Intersection Safety Improvements (i.e. Neck Yoke Road/Catron Blvd.)
- 8. How do you prefer to receive travel updates and notifications?

a. Website	e. TV news
b. Email	f. Radio
c. Social Media	g. Traveler Message Boards
d. Text	h. Other

US Highway 16	APID CITY-AREA
CORRELIDOR STUDY Resident	/Commuter Survey
1. Why do you choose US16 for your co	mmute? Circle One
6	at locations c. Other
Directness of travel	
2. Do you feel safe driving US16 in this	area?
a. Yes b. No	
3. Are there specific locations where y	ou don't feel safe?
4. How do you feel about the posted s	peed limit on US16 in this area?
a. Too fast b. Too slow	c. Just right
5. Do you feel it is easy to commute or on and off, no congestion)?	1 US16 (e.g. good signage, easy acco
a. Yes b. No	
6. How could your experience commut	ting on US16 be improved?
7. Circle the top 3 improvements that on a daily basis.	would enhance your user experience
on a daily basis. (a. Digital Messaging (i.e. weather/road	would enhance your user experient
a. Digital Messaging (i.e. weather/road condition warnings)	
on a daily basis. a. Digital Messaging (i.e. weather/road condition warnings) b. Variable Speed Limits based upon	d. Additional Turn Lanes
on a daily basis. a. Digital Messaging (i.e. weather/road condition warnings) b. Variable Speed Limits based upon real-time weather/traffic conditions	d. Additional Turn Lanes e. Roadway Lighting f. Additional Traffic Signals
on a daily basis. a. Digital Messaging (i.e. weather/road condition warnings) b. Variable Speed Limits based upon	d, Additional Turn Lanes e. Roadway Lighting
on a daily basis. a. Digital Messaging (i.e. weather/road condition warnings) b. Variable Speed Limits based upon real-time weather/traffic conditions c. Intersection Safety Improvements (i.e. Neck Yoke Road/Catron Blvd.)	d. Additional Turn Lanes e. Roadway Lighting f. Additional Traffic Signals g. Controlled/Improved Access h. Other
on a daily basis. a. Digital Messaging (i.e. weather/road condition warnings) b. Variable Speed Limits based upon real-time weather/traffic conditions c. Intersection Safety Improvements (i.e. Neck Yoke Road/Catron Blvd.)	d. Additional Turn Lanes e. Roadway Lighting f. Additional Traffic Signals g. Controlled/Improved Access h. Other
on a daily basis. a. Digital Messaging (i.e. weather/road condition warnings) b. Variable Speed Limits based upon real-time weather/traffic conditions c. Intersection Safety Improvements (i.e. Neck Yoke Road/Catron Blvd.) 8. How do you prefer to receive travel	d. Additional Turn Lanes e. Roadway Lighting f. Additional Traffic Signals g. Controlled/Improved Access h. Other updates and notifications?
<ul> <li>on a daily basis.</li> <li>a. Digital Messaging (i.e. weather/road condition warnings)</li> <li>b. Variable Speed Limits based upon real-time weather/traffic conditions</li> <li>c. Intersection Safety Improvements (i.e. Neck Yoke Road/Catron Blvd.)</li> <li>8. How do you prefer to receive travel a. Website</li> </ul>	d. Additional Turn Lanes e. Roadway Lighting f. Additional Traffic Signals g. Controlled/Improved Access h. Other updates and notifications? e. TV news





Thank you for your input | Learn more at: www.us16corridor.com

RAPID CITY-AREA			
So rigiway to			
Resident/Commuter Sur	vey		
1. Why do you choose US16 for your commute? Circle One			
a. convenience/ b. Stopping at locations c. Other			
Directness of travel along the way			
2. Do you feel safe driving US16 in this area?			
a. Yes (b)No			
3. Are there specific locations where you don't feel safe?			
	durn		
Spring Creek Load or Neck Yoke Moon Meadows turn	NIT 16		
16 by Bear Country			
4. How do you feel about the posted speed limit on US16 in this at	rea?		
a. Too fast b. Too slow C. Just right	$\geq$		
5. Do you feel it is easy to commute on US16 (e.g. good signage, e	asy access		
on and off, no congestion)?			
a. Yes b. No			
6. How could your experience commuting on US16 be improved?			
Stop lights at moon meadows			
& Ne IK Yoke.			
special lights at 164 Cation for when it is t	special lights at 16 & Cation for when it is toggy!		
7. Circle the top 3 improvements that would enhance your user e	xperience		
on a daily basis.			
a. Digital Messaging (i.e. weather/road condition warnings)			
h Variable Speed Limits based upon			
real-time weather/traffic conditions c. Intersection Safety Improvements g. Controlled/Improved Acce			
c. Intersection Safety Improvements (i.e. Neck Yoke Road/Catron Blvd.) h. Other	55		
8. How do you prefer to receive travel updates and notifications?			
a. Website e. TV news			
b. Email f. Radio (c.) Social Media g. Traveler Message Boards			
C. Social Media g. Traveler Message Boards			



1. Why do you choose US16 for your commute? Circle One

Convenience/ a., Directness of travel

b. Stopping at locations along the way

- c. Other
- 2. Do you feel safe driving US16 in this area? a Nes b. No
- 3. Are there specific locations where you don't feel safe?



- 4. How do you feel about the posted speed limit on US16 in this area? a. Too fast b. Too slow c Just right
- 5. Do you feel it is easy to commute on US16 (e.g. good signage, easy access on and off, no congestion)?

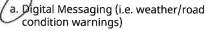


6. How could your experience commuting on US16 be improved?

## N/A

b. No

7. Circle the top 3 improvements that would enhance your user experience on a daily basis.



b. Variable Speed Limits based upon real-time weather/traffic conditions




f. Additional Traffic Signals g. Controlled/Improved Access

h. Other

d Additional Turn Lanes

e. Roadway Lighting

8. How do you prefer to receive travel updates and notifications?





c. Other

1. Why do you choose US16 for your commute? Circle One

a. Convenience/ Directness of travel

a Yes

b. Stopping at locations along the way

- 2. Do you feel safe driving US16 in this area?
- 3. Are there specific locations where you don't feel safe?
- 4. How do you feel about the posted speed limit on US16 in this area? a. Too fast b. Too slow (c.) Just right
- 5. Do you feel it is easy to commute on US16 (e.g. good signage, easy access on and off, no congestion)?
- 6. How could your experience commuting on US16 be improved?

## 7. Circle the top 3 improvements that would enhance your user experience on a daily basis.

a. Digital Messaging (i.e. weather/road condition warnings)

b. No

b. Variable Speed Limits based upon real-time weather/traffic conditions

d upon f. Additional Traffic Signals onditions g. Controlled/Improved Access

h. Other

d. Additional Turn Lanes

e. Roadway Lighting

č. Intersection Safety Improvements (i.e. Neck Yoke Road/Catron Blvd.)

8. How do you prefer to receive travel updates and notifications?

a. Website	(e.)TV news
b. Email	f. Radio
c. Social Media	g. Traveler Message Boards
d. Text	h. Other



1. Why do you choose US16 for your commute? Circle One

a. Convenience/

b. Stopping at locations c. Other along the way

- 2. Do you feel safe driving US16 in this area? a. Yes b. No
- 3. Are there specific locations where you don't feel safe?
- 4. How do you feel about the posted speed limit on US16 in this area? a. Too fast b. Too slow c. Just right
- 5. Do you feel it is easy to commute on US16 (e.g. good signage, easy access on and off, no congestion)?



6. How could your experience commuting on US16 be improved?

## 7. Circle the top 3 improvements that would enhance your user experience on a daily basis.

a. Digital Messaging (i.e. weather/road condition warnings)	d. Additional Turn Lanes
b. Variable Speed Limits based upon real-time weather/traffic conditions	e. Roadway Lighting f. Additional Traffic Signals
c. Intersection Safety Improvements	g. Controlled/Improved Access
(i.e. Neel, Velse Deed/Cotton Divid)	h Other
(i.e. Neck Yoke Road/Catron Blvd.)	h. Other
How do you prefer to receive trav a. Website	
How do you prefer to receive trav	el updates and notifications?
How do you prefer to receive trav a. Website	el updates and notifications? e. TV news



1. Why do you choose US16 for your commute? Circle One

(a)Convenience/ Directness of travel b. Stopping at locations c. Other along the way

- 2. Do you feel safe driving US16 in this area?
- 3. Are there specific locations where you don't feel safe?

flone

- 5. Do you feel it is easy to commute on US16 (e.g. good signage, easy access on and off, no congestion)?



6. How could your experience commuting on US16 be improved?

## 7. Circle the top 3 improvements that would enhance your user experience on a daily basis.

- a. Digital Messaging (i.e. weather/road condition warnings)
- b. Variable Speed Limits based upon real-time weather/traffic conditions

c. Intersection Safety Improvements (i.e. Neck Yoke Road/Catron Blvd.)

- d. Additional Turn Lanes e. Roadway Lighting
- f. Additional Traffic Signals
- g. Controlled/Improved Access
- h. Other
- 8. How do you prefer to receive travel updates and notifications?

a. Website	e. TV news
(b. Email)	f. Radio
c. Social Media	g. Traveler Message Boards
d. Text	h. Other

US Highway 16	APID CITY-AREA
COBRIDOR STUDY Resident	t/Commuter Survey
1. Why do you choose US16 for your o	commute? Circle One
a second de la contra de	g at locations c. Other
2. Do you feel safe driving US16 in th a Yes b. No	is area?
3. Are there specific locations where No Turn lane to	you don't feel safe? go on fink Cubin fo
<ul> <li>4. How do you feel about the posted a. Too fast</li> <li>5. Do you feel it is easy to commute on and off, no congestion)?</li> </ul>	
a. Yes b. No	
6. How could your experience comm	uting on US16 be improved?
<ol> <li>Circle the top 3 improvements tha on a daily basis.</li> </ol>	t would enhance your user experience
a. Digital Messaging (i.e. weather/road condition warnings)	d. dditional Turn Lanes e. Roadway Lighting
b. Variable Speed Limits based upon	f. Additional Traffic Signals
real-time weather/traffic conditions	Controlled (Improved Assess
real-time weather/traffic conditions c. Intersection Safety Improvements (i.e. Neck Yoke Road/Catron Blvd.)	g)Controlled/Improved Access h. Other
c. Intersection Safety Improvements	h. Other
c. Intersection Safety Improvements (i.e. Neck Yoke Road/Catron Blvd.)	h. Other

a. Website	e. TV news
b. Email	f. Radio
c. Social Media	g. Traveler Message Boards
d. Text	h. Other

1

RAPID CITY-AREA US Highway 16 CORRIDOR STUDY **Resident/Commuter Survey** 1. Why do you choose US16 for your commute? Circle One a. Convenience/ b. Stopping at locations (c. Other Directness of travel along the way QUICKEST WAY TO 2. Do you feel safe driving US16 in this area? DEPENDS ON WHERE a. Yes b. No 3. Are there specific locations where you don't feel safe? as HUL CITY RO & 16 AND ELMA 16 (MANN ST) A REDUCED SPEED ON MAN ST DURAND SUMMER THERE ALL TRAFFIC CONTRIS NEDRO 4. How do you feel about the posted speed limit on US16 in this area? a. Too fast ON MAIN b. Too slow c. Just right IN HILL CITY 5. Do you feel it is easy to commute on US16 (e.g. good signage, easy access on and off, no congestion)? D. NO EXCORT ALLAS ABOUL a. Yes 6. How could your experience commuting on US16 be improved? AS STATED ABOUL. 7. Circle the top 3 improvements that would enhance your user experience on a daily basis. a. Digital Messaging (i.e. weather/road d. Additional Turn Lanes condition warnings) e. Roadway Lighting b.Wariable Speed Limits based upon f. Additional Traffic Signals real-time weather/traffic conditions g.)Controlled/Improved Access c. Intersection Safety Improvements h. Other (i.e. Neck Yoke Road/Catron Blvd.) 8. How do you prefer to receive travel updates and notifications? (a)Website e. TV news b/Email f. Radio Social Media g. Traveler Message Boards d. Text h. Other NOWS CAPIL



c. Other

- 1. Why do you choose US16 for your commute? Circle One
  - a. Convenience/ Directness of travel
- b. Stopping at locations along the way
- 2. Do you feel safe driving US16 in this area? a. Yes b. No
- 3. Are there specific locations where you don't feel safe?
- 4. How do you feel about the posted speed limit on US16 in this area? a. Too fast b. Too slow c. Just right
- 5. Do you feel it is easy to commute on US16 (e.g. good signage, easy access on and off, no congestion)? a. Yes b. No
- 6. How could your experience commuting on US16 be improved?

## 7. Circle the top 3 improvements that would enhance your user experience on a daily basis.

d. Additional Turn Lanes

f. Additional Traffic Signals

g. Controlled/Improved Access

e. Roadway Lighting

h. Other

- a. Digital Messaging (i.e. weather/road condition warnings)
- b. Variable Speed Limits based upon real-time weather/traffic conditions
- c. Intersection Safety Improvements (i.e. Neck Yoke Road/Catron Blvd.)
- 8. How do you prefer to receive travel updates and notifications?

a. Website	e. TV news
b Email	f. Radio
c. Social Media	g. Traveler Message Boards
d. Text	h. Other



1. Why do you choose US16 for your commute? Circle One

Convenience/
 Directness of travel

- b. Stopping at locations c. Other along the way
- 2. Do you feel safe driving US16 in this area?
- 3. Are there specific locations where you don't feel safe?
- 5. Do you feel it is easy to commute on US16 (e.g. good signage, easy access on and off, no congestion)?



6. How could your experience commuting on US16 be improved? higher speed himit - fewer cops

## 7. Circle the top 3 improvements that would enhance your user experience on a daily basis.

- a. Digital Messaging (i.e. weather/road condition warnings)
- b. Variable Speed Limits based upon real-time weather/traffic conditions
- e. Roadway Lighting

h. Other

d. Additional Turn Lanes

- f. Additional Traffic Signalsg. Controlled/Improved Access
- c. Intersection Safety Improvements (i.e. Neck Yoke Road/Catron Blvd.)
- 8. How do you prefer to receive travel updates and notifications?

a. Website	e. TV news
b. Email	f. Radio
c. Social Media	g. Traveler Message Boards
d. Text	h. Other



1. Why do you choose US16 for your commute? Circle One

a. Convenience/ Directness of travel b. Stopping at locations c. Other along the way

- 2. Do you feel safe driving US16 in this area? a. Yes - t- b. No
- 3. Are there specific locations where you don't feel safe?



- 4. How do you feel about the posted speed limit on US16 in this area?
   a. Too fast
   b. Too slow
   C Just right
- 5. Do you feel it is easy to commute on US16 (e.g. good signage, easy access on and off, no congestion)?

්)Yes b. No

- 6. How could your experience commuting on US16 be improved?
- 7. Circle the top 3 improvements that would enhance your user experience on a daily basis.
  - a. Digital Messaging (i.e. weather/road condition warnings)

b. Variable Speed Limits based upon

e. Roadway Lighting

h. Other

(f)Additional Traffic Signals

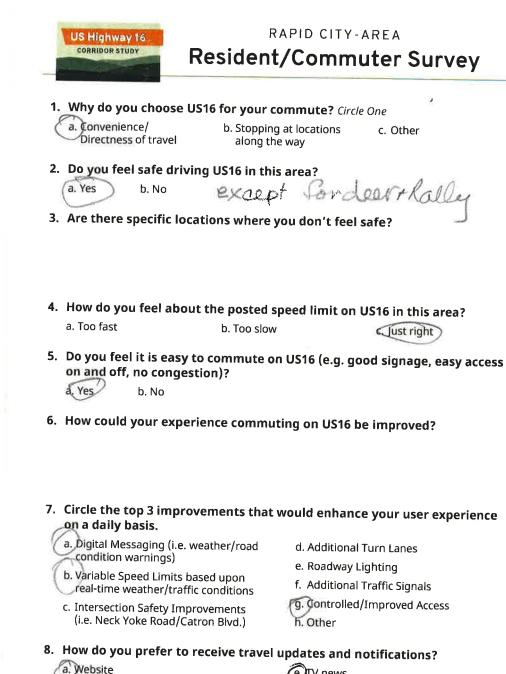
d, Additional Turn Lanes

- g. Controlled/Improved Access
- c. Intersection Safety Improvements (i.e. Neck Yoke Road/Catron Blvd.)

real-time weather/traffic conditions

8. How do you prefer to receive travel updates and notifications?

a. Website	©TV news
b. Email	f. Radio
c. Social Media	g. Traveler Message Boards
d. Text	h. Other



a. Website	e)TV news
b. Email	f. Radio
c. Social Media	g. Traveler Message Boards
d.) ext	h. Other

US Highway 16 CORRIDOR STUDY	RAPID CITY-AREA dent/Commuter Survey
<ol> <li>Why do you choose US16 for a. Convenience/ b. Directness of travel</li> <li>Do you feel safe driving US1 a. Yes b. No</li> </ol>	Stopping at locations c. Other along the way
3. Are there specific locations	where you don't feel safe?
	Too slow c. Just right
on and off, no congestion)? a. Yes b. No	
a. Yes b. No	commuting on US16 be improved?
a. Yes b. No 6. How could your experience	
<ul> <li>a. Yes</li> <li>b. No</li> <li>6. How could your experience</li> <li>7. Circle the top 3 improvement</li> </ul>	r/road d.Additional Turn Lanes e. Roadway Lighting tions f. Additional Traffic Signals g. Controlled/Improved Access
<ul> <li>a. Yes b. No</li> <li>6. How could your experience</li> <li>7. Circle the top 3 improvement on a daily basis.</li> <li>a. Digital Messaging (i.e. weather condition warnings)</li> <li>b. Variable Speed Limits based up real-time weather/traffic condition Safety Improveme (i.e. Neck Yoke Road/Catron Blw</li> <li>8. How do you prefer to received</li> </ul>	Additional Turn Lanes e. Roadway Lighting oon tions f. Additional Traffic Signals g. Controlled/Improved Access vd.) h. Other e travel updates and notifications?
<ul> <li>a. Yes b. No</li> <li>6. How could your experience</li> <li>7. Circle the top 3 improvement on a daily basis.</li> <li>a. Digital Messaging (i.e. weather condition warnings)</li> <li>b. Variable Speed Limits based up real-time weather/traffic condition c. Intersection Safety Improvement (i.e. Neck Yoke Road/Catron Bly 8. How do you prefer to received a. Website</li> </ul>	hts that would enhance your user experience (road d. Additional Turn Lanes e. Roadway Lighting bon f. Additional Traffic Signals ints g. Controlled/Improved Access yd.) h. Other e travel updates and notifications? e. TV news
<ul> <li>a. Yes b. No</li> <li>6. How could your experience</li> <li>7. Circle the top 3 improvement on a daily basis.</li> <li>a. Digital Messaging (i.e. weather condition warnings)</li> <li>b. Variable Speed Limits based up real-time weather/traffic condition Safety Improveme (i.e. Neck Yoke Road/Catron Blw</li> <li>8. How do you prefer to received</li> </ul>	Additional Turn Lanes e. Roadway Lighting oon tions f. Additional Traffic Signals g. Controlled/Improved Access vd.) h. Other e travel updates and notifications?



- 1. Why do you choose US16 for your commute? Circle One
  - a. Convenience/ Directness of travel

(b. Stopping at locations along the way

c. Other

c) ust right

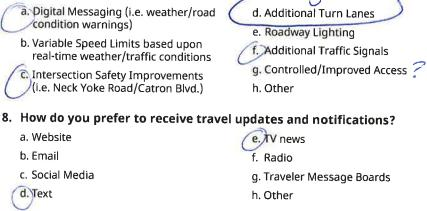
2. Do you feel safe driving US16 in this area? a. Yes b,No

3. Are there specific locations where you don't feel safe? yes! Near Bear Country + Reptile Gardens + anywhere along the way when someone has to turn off the highway as there are very few turning lanes!

- 4. How do you feel about the posted speed limit on US16 in this area? a. Too fast b. Too slow
- 5. Do you feel it is easy to commute on US16 (e.g. good signage, easy access a. Yes ( No more clange was then someone has to slow almost to a stop to then left.
- 6. How could your experience commuting on US16 be improved?

adding more forning lanes throughout the Coindor.

#### 7. Circle the top 3 improvements that would enhance your user experience on a daily basis.





c. Other

1. Why do you choose US16 for your commute? Circle One

a Convenience/ Directness of travel b. Stopping at locations along the way

- 2. Do you feel safe driving US16 in this area?
- 3. Are there specific locations where you don't feel safe?

Catron BLUD Intersection

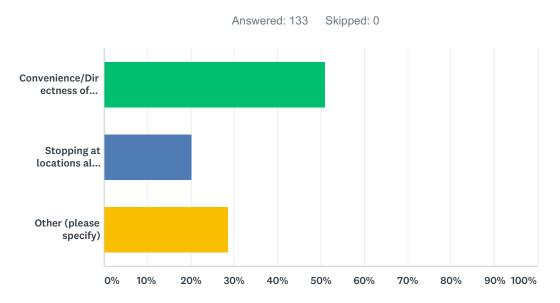
- 4. How do you feel about the posted speed limit on US16 in this area?
   a. Too fast
   b. Too slow
   (c.) ust right
- 5. Do you feel it is easy to commute on US16 (e.g. good signage, easy access on and off, no congestion)?
  (a.) es b. No
- 6. How could your experience commuting on US16 be improved?

## 7. Circle the top 3 improvements that would enhance your user experience on a daily basis.

- a. Digital Messaging (i.e. weather/road condition warnings)
- b. Variable Speed Limits based upon real-time weather/traffic conditions

c. Intersection Safety Improvements (i.e. Neck Yoke Road/Catron Blvd.)

- d. Additional Turn Lanes e. Roadway Lighting
- f. Additional Traffic Signals
- g. Controlled/Improved Access
- h. Other
- 8. How do you prefer to receive travel updates and notifications?
  - a. Websitee. TV newsb. Emailf. Radioc. Social Mediag. Traveler Message Boardsd. Texth. Other



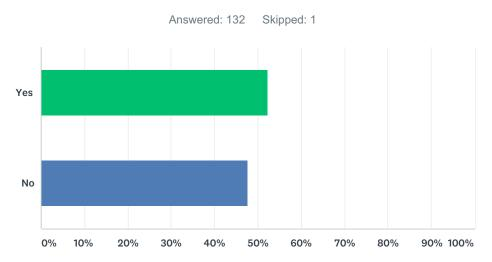
## Q1 Why do you choose to travel on US16 in this area?

ANSWER CHOICES	RESPONSES	
Convenience/Directness of travel	51.13%	68
Stopping at locations along the way	20.30%	27
Other (please specify)	28.57%	38
TOTAL		133

#	OTHER (PLEASE SPECIFY)	DATE
1	I live in this area	10/10/2019 7:44 PM
2	Work	10/3/2019 4:09 PM
3	My Route to work	10/1/2019 1:32 PM
4	Daily commute	9/27/2019 11:27 AM
5	Own Business along Hwy 16	9/27/2019 10:18 AM
6	Because there are no other viable routes from Hill City to Rapid City, duh	9/27/2019 8:00 AM
7	I live along this route and go to work every day.	9/26/2019 12:02 PM
8	Only way to get where I'm going	9/22/2019 7:22 PM
9	Live inCopper Oaks work in Rapid City	9/18/2019 7:27 PM
10	I live on Neck Yoke Road	9/18/2019 11:37 AM
11	Daily Commute	9/18/2019 11:27 AM
12	I live in the area & travel through it for work, church, and kids' schools.	9/15/2019 10:28 PM
13	I work at a church off of highway 16.	9/15/2019 9:52 AM
14	Our church and kids school is here.	9/12/2019 10:26 AM
15	Zion school	9/12/2019 9:38 AM
16	Delivery of automotive parts to Custer	9/12/2019 1:19 AM
17	Kids go to calvary christian school	9/11/2019 11:27 PM
18	School/church	9/11/2019 11:11 PM

19	Drive to to school daily	9/11/2019 6:28 PM
20	Son's school is along Hwy 16	9/11/2019 4:57 PM
21	My kids go to school at Zion Lutheral	9/11/2019 1:51 PM
22	school/church/relatives live that way.	9/11/2019 1:22 PM
23	our church/my daughter's school is there	9/11/2019 1:17 PM
24	Work	9/11/2019 12:46 PM
25	To take my child to school	9/11/2019 9:19 AM
26	Work	9/11/2019 5:58 AM
27	Kids school	9/10/2019 11:04 PM
28	We live off of Hwy 16	9/10/2019 10:37 PM
29	Taking my son to school at Calvary Christian School	9/10/2019 10:30 PM
30	Driving my son to school at Zion Lutheran	9/10/2019 9:31 AM
31	My job is located on this stretch.	9/8/2019 4:33 PM
32	Attend Church and School on HWY 16	9/8/2019 1:24 PM
33	We live off highway 16	8/21/2019 11:17 PM
34	This is where I live.	8/21/2019 1:52 PM
35	Work	8/20/2019 4:35 PM
36	Own residence in area	7/31/2019 11:52 AM
37	Live in the Busted Five community	7/28/2019 4:53 PM
38	I live off Carton Blvd and Hwy 16	7/27/2019 5:54 PM

### Q2 Do you feel safe traveling on US16 in this area?



ANSWER CHOICES	RESPONSES	
Yes	52.27%	69
No	47.73%	63
TOTAL		132

## Q3 Are there specific locations where you don't feel safe?

Answered: 121 Skipped: 12

#	RESPONSES	DATE
1	Catron and Hwy 16	11/6/2019 2:01 PM
2	Trying to take a left turn off of Neck Yoke Rd. onto Hwy 16-headed west.	10/10/2019 7:44 PM
3	I wouldn't characterize it as feeling unsafe, but from 1/2 mile north and south of Reptile Gardens with popular businesses on both sides of the road; a heavy volume of cars turning off of U.S. 16 (many of whom are tourists); extra caution is warranted.	10/3/2019 8:31 PM
1	Pulling out of Moon meadows turning left	10/3/2019 4:09 PM
5	intersection by reptile gardens and neck yoke road/ship wrecks restaurant.	10/1/2019 4:34 PM
6	Moon Meadows Intersection with Hwy 16	10/1/2019 1:32 PM
7	16 and Neck Yoke, 16 and Moon Meadows, 16 and Cathedral	10/1/2019 12:44 PM
3	Turning off hwy 16 by Zion Lutheran is dangerous in mornings dropping children off for school. Feel the speed is too fast when trying to get off to make turns or leaving there during busy hours.	9/30/2019 10:00 PM
)	All the way from Reptile Gardens into Rapid City	9/27/2019 11:27 AM
10	1. By mile marker #53 coming down the hill going N towards Rapid City. (By Hillside Country Cabins) Speed is way to fast and no signage for curve ahead. 2. No signage for turn into for Hillside Country Cabins. 3. People coming out of Hillside Country Cabins do not go through the center section and hit the posts, go through the wrong way or get honked at. Center Section not marked other than 2 posts and one was ran over months ago. 4. Coming into there is very dangerous since they are in the fast lane turning in the property. Signage is paid for 2 signs to help from accidents from occurring. 5. Jake brakes for trucks are used and scare the drives, customers and get bad feedback due to this and speed noice of the vehicles. 6. Rumble strips by property are very disruptive to the customers because no one can run the speed and hit them All the time. 7. From the Cosmos turn in to after Hillside Country Cabins should be reduced speed due to the way people drive. 8. Repeated accidents have occur here plus, people flying into our property to prevent getting ran into. 9. Car came into Hillside Country Cabins property at high speeds and almost flipped going down the side of the property.	9/27/2019 10:18 AM
11	3 forks area can get dicey driving westbound on 16 when tourists are turning north on 385, but IT DOES NOT require a traffic light. A flashing yellow warning light maybe, but NOT a full fledged traffic signal.	9/27/2019 8:00 AM
12	Along the major attraction intersections. Busy times of the year make me nervous.	9/26/2019 3:37 PM
13	At Moon Meadows and at Reptile Gardens. And if the Croell pit gets going, I see potential for dangers with trucks going in and out.	9/26/2019 12:02 PM
14	Moon meadows, reptile gardens, intersection of Catron blvd and highway 16	9/26/2019 10:52 AM
15	I go between Neck Yoke Rd turnoff and into Rapid City most weekdays around 7:30-8:00 am. During that time if people followed the speed limit I think it would be fine, it's the tailgating and people weaving in and out of traffic over this area that are scary. Also not infrequently fog or other weather reduces visibility significantly and it can be very hazardous.	9/22/2019 7:22 PM
6	no	9/22/2019 1:50 PM
17	Reptile Garden & at Bear Country entrances	9/20/2019 8:40 AM
8	Rockerville area; traffic crossing coming out of Bear Country turning to go towards Rapid City and in the Reptile Gardens section of the road.	9/20/2019 8:31 AM
19	no	9/19/2019 5:00 PM
20	Reptile Gardens to Butterfield Flats (the convenience store right before Rockerville); Traffic coming	9/19/2019 2:43 PM

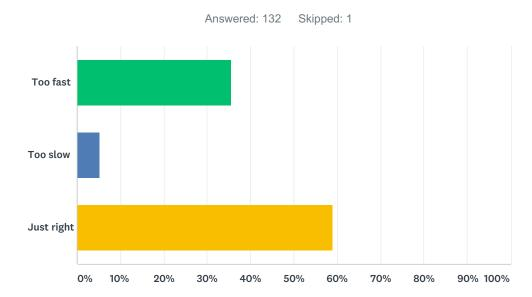
21	Downhill traffic from Rockerville Fire Station #1 to Fort Hays the speed of traffic particularly in wet or snow conditions and vehicles trying to enter the highway.	9/18/2019 11:59 AM
22	Intersection near Reptile Garden is very busy with cross traffic entering highway.	9/18/2019 11:58 AM
23	Neck Yoke road and hwy 16 intersection	9/18/2019 11:37 AM
24	Neck Yoke/Reptile Gardens is very hazardous. And the Area from Reptile Gardens all the way to the edge of Rapid City where there is a divided highway is extremely dangerous with cars slowing in the passing lane to turn.	9/18/2019 11:27 AM
25	Reptile gardens turning to go to hart ranch	9/18/2019 11:01 AM
26	With increased traffic flow over the past 1.5-2 years to the area, the turn out of Zion Lutheran in either direction is getting more and more difficult (especially on school day mornings at 8 and evenings at 5).	9/15/2019 10:28 PM
27	No	9/15/2019 8:45 PM
28	From the intersection at Catron Boulevard to the intersection at Cathedral Drive is very dangerous as very few people actually go the speed limit of 60, 50, or 35.	9/15/2019 9:52 AM
29	Pulling out from Neck Yoke Rd. And the area by Calvary and Zion in the mornings.	9/14/2019 2:41 PM
30	Entering and exiting school properties on HWY 16.	9/13/2019 11:20 PM
31	No	9/13/2019 3:06 PM
32	Intersection of Neck Yoke Road	9/13/2019 2:29 PM
33	The intersections that have no traffic signals.	9/13/2019 8:37 AM
34	Top of the hill right outside of Rapid City as you head south.	9/12/2019 10:20 PM
35	By reptile gardens	9/12/2019 6:19 PM
36	Top of Mt. Rushmore Road near First Assemby, Zion, Calvary Baptist Church, especially with fog!	9/12/2019 4:07 PM
37	No	9/12/2019 3:36 PM
38	Crossing out of Zion Lutheran across US-16 to head south	9/12/2019 10:26 AM
39	Reptile Gardens area especially in the summer during tourist season	9/12/2019 9:53 AM
40	The intersection of Zion and Calvary school entrances	9/12/2019 9:38 AM
41	Reptile Gardens Hart Ranch Intersection, Moon Meadows Intersection,	9/12/2019 6:31 AM
42	The intersection in front of Reptile Gardens.	9/12/2019 1:19 AM
43	Moon Meadows intersection and trun onto Neck Yoke	9/12/2019 12:32 AM
44	Leaving and turning into calvary christian school. The speed limit is 60 mph and cars get stopped in the median while trying to turn. The speed limit needs lowered and there needs to be a stoplight at least during school drop off and pickup times.	9/11/2019 11:27 PM
45	Intersection by Zion and Calvary Christian. There have been accidents at this intersection and there is no specified turning lane into Zion either but could be.	9/11/2019 11:11 PM
46	I don't feel safe turning into school, Zion Lutheran, when it is busy at drop off and pick up time. Calvary Baptist School is on the other side of the highway and they are crossing the highway too.	9/11/2019 8:08 PM
47	The turn into Zion parking lot on school mornings along with family heading to Calvary school across the road and high traffic from 7:50 to 8:15 it is difficult to see with lines of cars waiting to turn each direction high amount of on coming cars. At 3pm it repeats.	9/11/2019 6:28 PM
48	Between Catron Blvd & North down the hill into RC	9/11/2019 4:57 PM
49	The intersection of Hwy 16 and the entrances into Zion Lutheran Church and the Baptist church on the other side (especially during school drop off and pick up hours)	9/11/2019 4:32 PM
50	The pullouts in the median by Zion Lutheran school after dropping off or picking up kids.	9/11/2019 4:04 PM
51	When trying to leave the church and school at 4550 it is often very difficult. I have personally witnessed 2 accidents near this location. Also the top of the hill between Catron and Cathedral often has HORRIBLE fog which makes it scary.	9/11/2019 4:02 PM

52	Crossing on 16 from where the fire station is at.	9/11/2019 3:09 PM
53	The area that turns into Zion Lutheran School is where I drop my children off everyday. When it is foggy turning into an out of this parking lot feels very unsafe.	9/11/2019 2:21 PM
54	Crossing the road to the school, especially in the fog, is incredibly dangerous. We have had some very close calls trying to cross the highway.	9/11/2019 1:51 PM
55	Turning left/right into parking lots example Zion Lutheran and Calvary Baptist	9/11/2019 1:49 PM
56	Crossing multiple lanes of traffic by the Moon Meadows exit route is always a challenge. Visibility northbound is minimal due to the hill by the turn.	9/11/2019 1:46 PM
57	Turning southbound out of Zion Lutheran church and SCHOOL onto HWY 16 at 8am and 3pm turning into Reptile gardens from heading south on HWY 16.	9/11/2019 1:22 PM
58	Yes, when turning to Zion Lutheran Church.	9/11/2019 1:17 PM
59	Zion Lutheran/Memorial Christian intersection, neck yoke road intersection	9/11/2019 1:07 PM
60	Coming up from Rapid City to Keystone there are lots of deer that end up crossing the road and create potential opportunities for impacts. There are a few spots where water crosses the road and in winter time it can become icy and slick. During periods of spring thaw this same event may occur.	9/11/2019 12:46 PM
61	Intersection of Neck Yoke Road and 16. Cars pull onto 16 sometimes without taking into account the oncoming traffic and speed.	9/11/2019 12:39 PM
62	no	9/11/2019 12:17 PM
63	Leaving rockerville going into the hills the on-ramp is dangerous	9/11/2019 12:09 PM
64	Cathedral Drive to Bear Country. Rockerville area	9/11/2019 12:08 PM
65	From reptile gardens all the way to Cathedral Drive, I am on high alert. There is so much traffic at a high rate of speed. There needs to be more turning lanes to the right and left and possibly more stoplights. A particularly scary part of the road is by NAU, Calvary Christian and Zion Lutheran Schools. I have witnessed 2 accidents in 2 years and MULTIPLE "close calls".	9/11/2019 11:46 AM
66	Near the schools. Calvary Christian & Zion Lutheran during drop off and pick up times. It gets dangerously congested with cars speeding by at 60mph. This is a school zone and it should be posted as such, with a much slower mph in this area. 50mph or less?	9/11/2019 9:30 AM
67	In the morning, the intersection to cross Hwy 16 to either get to Calvary Christian and Zion Lutheran Christian School is crowded and dangerous to cross. I have witnessed many close calls and accidents of travelers trying to get in and out of these 2 locations. I feel flashing lights need to be installed informing drivers of school location as there is so much traffic and congestion in the morning.	9/11/2019 9:19 AM
68	Yes turn offs to the service road especially with the fog.	9/11/2019 8:09 AM
69	Turn at Reptile Gardens can get backed up. The turn onto 16 from Reptile Gardens or Neck Yoke can get backed up and people are pressed to find a break in the traffic big enough to merge in.	9/11/2019 6:06 AM
70	Ascending the top of the hill where cars are crossing traffic, coming from or going to the two schools.	9/11/2019 5:58 AM
71	Up at top between Zion and Calvary schools. Any turnoff with no turning lanes	9/11/2019 5:46 AM
72	The spot by Zion Lutheran & Calvary Baptist	9/11/2019 4:36 AM
73	Around heart ranch turn off	9/10/2019 11:44 PM
74	Catron intersection to past bear country	9/10/2019 11:25 PM
75	Top of hwy 16 where 2 churches/ schools are. Traffic is crazy and hwy speed is 50!	9/10/2019 11:17 PM
76	Turning off Enchantment Rd onto 16 and crossing 16 at Calvary/Zion median	9/10/2019 11:17 PM
77	At the top of the hill by the 2 schools.	9/10/2019 11:05 PM
78	Hwy 16 by Calvary Christian School and Zion. The traffics into both schools gets congested and unsafe with cross traffic turning	9/10/2019 11:04 PM
79	Yes	9/10/2019 11:00 PM

80	The crossing by Calvary Baptist Church and Zion church. Also by reptile gardens. We live by peaceful Pines, and I strongly believe there should be left turn lanes in these types of intersections.	9/10/2019 10:50 PM
81	The crossings by the two schools - Calvary and Zion. They are a mess on school mornings and afternoons.	9/10/2019 10:37 PM
82	The highway crossing either north or south between Calvary Christian School and Zion Lutheran. Line of sight is very limited due to the hill and often the foggy weather conditions, in addition to the high speeds. A stoplight at that intersection would add to safety and limit speed.	9/10/2019 10:30 PM
83	intersections at the following locations At the entrance to Zion Lutheran Church/Calvary Baptist Addison Ave Promise rd, Table Rock rd, Enchantment rd.	9/10/2019 7:18 PM
84	intersection by Reptile Gardens, Hart Ranch, RC Christian school	9/10/2019 3:11 PM
85	Top of US 16 in front of Calvary Baptist Church Reptile Gardens/Neck Yoke Rd	9/10/2019 2:36 PM
86	the intersection of Catron Blvd. and hwy 16. Also the area where Reptile Gardens and the other businesses in that valley need to cross traffic to go North or South	9/10/2019 2:30 PM
87	Between Fairmont Dr and Old McDonalds Farm would be an area I probably feel the most unsafe as there are so many people trying to go so fast through there (my guess is mostly locals) while that area is full off turn offs to businesses, tourist destinations, and an increasing number of residential areas.	9/10/2019 2:21 PM
88	Near yoke neck road during rain, snow, ice, or fog. 16 and catron during fog	9/10/2019 2:02 PM
89	Yes!!!!! The intersection with Calvary Lutheran and Zion Lutheran schools in the morning and after school. I have seen numerous car accidents there. There is often fog. There must be some kind of traffic light. Will it take a child dying in a car accident before safety is taken more seriously?	9/10/2019 9:31 AM
90	Sometimes I feel like the area between Highway 60 and patron Avenue section can get a little unsafe with just the sheer amount of cars that always seem to be there.	9/8/2019 4:33 PM
91	no	9/8/2019 1:24 PM
92	No	9/8/2019 9:59 AM
93	Highway 16 and Catron boulevard intersection.	9/7/2019 6:42 PM
94	At the cross road leaving Zion and Calvary schools! So dangerous with so many children involved!	9/3/2019 7:02 PM
95	I do not feel safe turning in and out of local businesses between Old McDonald Farm and the Stratobowl Trail along Highway 16.	9/3/2019 1:35 PM
96	Turning onto 16 from Zion Lutheran	8/31/2019 8:21 PM
97	Turning into Zion Lutheran to take my kids to school and then to work at BHOSC	8/29/2019 7:43 PM
98	intersection of 16 and Catron blvd	8/25/2019 3:54 PM
99	It is hard making a turn out of the Zion Lutheran Church parking lot going both directions as traffic is fast and the traffic coming up the hill can be difficult to see.	8/22/2019 4:10 PM
100	Bear country hill	8/21/2019 11:17 PM
101	Reptile gardens area and rockerville intersections	8/21/2019 7:39 PM
102	The entirety of the road becomes quite dangerous during peak tourist season. Maybe better signage for attractions and larger median turning areas.	8/21/2019 1:52 PM
103	No	8/21/2019 1:13 PM
104	Catron/Rushmore intersection (Rushmore overpassing Catron would help). Rushmore/Neck Yoke (another overpass with ramps would help).	8/21/2019 1:11 PM
105	the medical building near cantron crossing has too many people crossing the hwy 16, you have to brake for them a lot (cutting way to close when they cross). They should use a light and back road or feeder road to get entrance. Direct access from 16 is scary!	8/21/2019 10:20 AM
106	At the crest of hill between Cathedral and 16B.	8/20/2019 4:35 PM

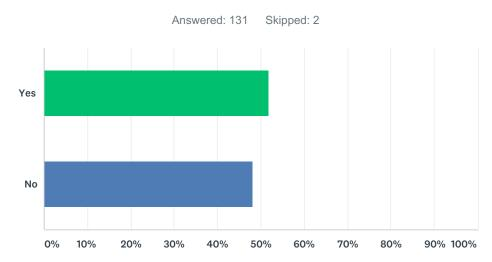
107	Long eastbound downhill from Bear Country, the crossroads near Reptile Gardens/Neck Yoke, and when driving east bound at Rockerville intersection. A bit uncomfortable with the merging traffic from 16A heading eastbound.	8/20/2019 3:30 PM
108	Reptile Gardens area	8/19/2019 9:17 PM
109	Catron/16 intersection, Catron/Healing Way intersection, Addison Ave/16 intersection	8/8/2019 4:11 AM
110	Neck Yoke Road and Hwy 16 intersection Catron Blvd and Hwy 16 intersection	8/5/2019 2:09 PM
111	Frontage roads turning onto hwy 16	8/5/2019 12:03 PM
112	Cross traffic at Neck Yoke, Large gravel trucks entering and exiting at the Perli pit area, and slowing to turn off the road into side streets	8/3/2019 3:24 PM
113	Reptile Gardens area has so many turn lanes marked and so few traveling the lanes know which is what. Also the turning of truck traffic from the gravel pit is stopped for the time being, (maybe so no one comments on it in this survey) but when they have come out of the pit to make their way onto the US HWY 16 it is the worst! They are slow and the turn coming up the hill is blind. The traffic going down the hill toward them is picking up speed not expecting massive trucks blocking the highway. Very dangerous and sure to kill. Traffic turning out of Bear Country is dangerous as they have no stacking lane to enter when turning left. Mostly cars turn out into 65 mph traffic and creep up the hill or cross all traffic coming down that hill and it's chaos.	8/3/2019 2:58 PM
114	The area by Reptile Gardens can sometimes be an issue during the main tourist months when people are trying to turn in various directions or cross over lanes to go in the opposite direction. The big issue is when tourists do not know where they are going and suddenly stop, slow down, or try to quickly turn due to the designated speed in that area.	8/2/2019 10:57 AM
115	Moon Meadows Road to Rapid City, Fairmont Blvd.	7/31/2019 3:06 PM
116	Yes	7/31/2019 11:52 AM
117	Reptile Gardens area	7/31/2019 8:49 AM
118	Most intersections	7/28/2019 4:53 PM
119	Ft. Hayes Drive Moon Meadows	7/28/2019 9:42 AM
120	Intersection Catron Blvd and Healing Way	7/27/2019 5:54 PM
121	Neck Yoke turn off and Copper Oaks turn off	7/27/2019 4:54 PM

## Q4 How do you feel about the posted speed limit on US16 in this area?



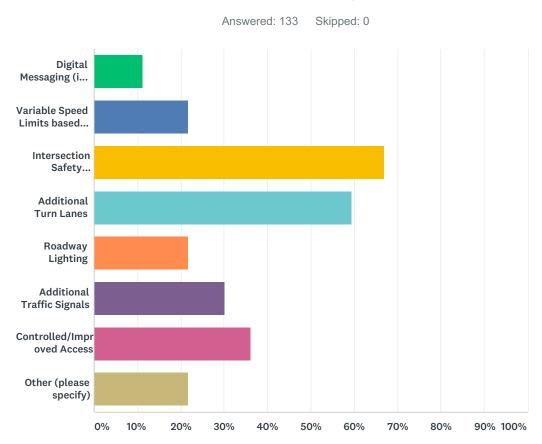
ANSWER CHOICES	RESPONSES	
Too fast	35.61% 4	7
Too slow	5.30%	7
Just right	59.09% 73	78
TOTAL	132	2

# Q5 Do you feel it is easy to commute on US16 (e.g. good signage, easy access on and off, no congestion)?



ANSWER CHOICES	RESPONSES	
Yes	51.91%	68
No	48.09%	63
TOTAL		131

## Q6 Circle the top 3 improvements that would enhance your user experience on a daily basis.

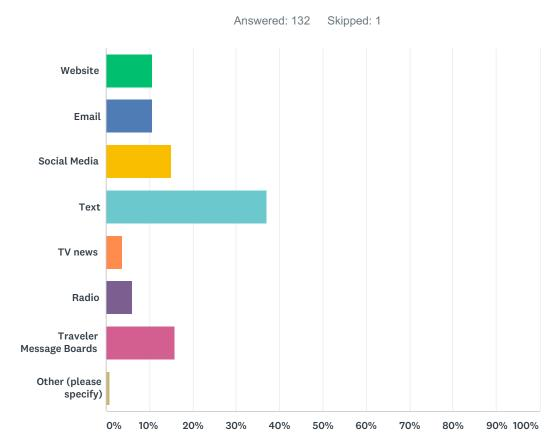


ANSWER CHOICES		RESPONSES	
Digital Messaging (i.e. weather/road condition warnings)		11.28%	15
Variable	Speed Limits based upon real-time weather/traffic conditions	21.80%	29
Intersect	ion Safety Improvements (i.e. Neck Yoke Road/Catron Blvd.)	66.92%	89
Additiona	al Turn Lanes	59.40%	79
Roadway Lighting		21.80%	29
Additional Traffic Signals		30.08%	40
Controlled/Improved Access		36.09%	48
Other (please specify)		21.80%	29
Total Respondents: 133			
#	OTHER (PLEASE SPECIFY)	DATE	
1	PLEASE do not add any additional traffic signals. I'm begging you!	10/3/2019 8:31 PM	
2	Speed limits by business and residential areas	9/27/2019 10·18 AM	

2	Speed limits by business and residential areas.	9/27/2019 10:18 AM
3	Need additional traffic signal at Moon meadows and highway 16	9/26/2019 10:52 AM
4	Nothing is needed on Hwy 16.	9/19/2019 5:00 PM

5	no billboards!!	9/19/2019 2:54 PM
6	Acceleration / Deceleration Turn Lanes	9/18/2019 11:59 AM
7	Roadway lighting is moreso needed in foggy or bad weather conditions	9/15/2019 10:28 PM
8	additional cell phone service coverage	9/12/2019 3:36 PM
9	I would love to see a way, lights or lanes, to better cross traffic by Zion Lutheran and Calvary Baptist School.	9/11/2019 8:08 PM
10	I'm not sure which would be better at the intersection of 16 and the church parking lots (Lutheran and Baptist) - additional turn lanes or additional traffic signals.	9/11/2019 4:32 PM
11	Lower speed limit and signs reminding people to use headlights when visibility is limited.	9/11/2019 1:51 PM
12	Would love a service road on the east side of HWY	9/11/2019 1:22 PM
13	I believe there should be an additional traffic light at the school zone.	9/11/2019 9:30 AM
14	Complete the access road through to Black Hills Energy.	9/11/2019 5:58 AM
15	Reptile Gardens area has too many on/off areas. Speed is to fast for this area.	9/10/2019 11:25 PM
16	Reduced speed limi	9/10/2019 11:17 PM
17	Calvary Christian and Lutheran school	9/10/2019 11:00 PM
18	The intersection of Catron and Highway 16 should be improved to be like exit 61 on interstate 90.	9/10/2019 10:50 PM
19	I think that if you could make traffic flow continuously at Hwy 16 and catron Blvd. would help so much with safety. I'm not sure what that would entail but it would seem that eliminating that light and adding a bridge perhaps would be a good solution	9/10/2019 2:30 PM
20	Need additional slow lane on long hill climbs	9/8/2019 9:59 AM
21	A frontage road or bike/walking path between local businesses on Highway 16	9/3/2019 1:35 PM
22	Turn lanes to churches and businesses. And slowing down!	8/29/2019 7:43 PM
23	Overpasses and ramps at intersections	8/21/2019 1:11 PM
24	get rid of noncontrolled crossing areas	8/21/2019 10:20 AM
25	Change the asphalt center ditch to grass.	8/20/2019 3:30 PM
26	Widened median to allow storage, deceleration lanes	8/3/2019 3:24 PM
27	Wider median to help vehicles stack while attempting turns.	8/3/2019 2:58 PM
28	not sure	7/31/2019 8:49 AM

## Q7 How do you prefer to receive travel updates and notifications?



ANSWER CHOICES	RESPONSES	
Website	10.61%	14
Email	10.61%	14
Social Media	15.15%	20
Text	37.12%	49
TV news	3.79%	5
Radio	6.06%	8
Traveler Message Boards	15.91%	21
Other (please specify)	0.76%	1
TOTAL		132

#	OTHER (PLEASE SPECIFY)	DATE
1	Email update buglebradly@gmail.com	7/27/2019 5:54 PM